Winterport

Habitat Connectivity



This map is nonregulatory and is intended for planning purposes only



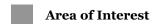


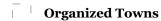



Beginning with Habitat (BwH)

equips Maine communities, landowners, and conservation partners with tools to protect, restore, and connect important habitats and ecosystems in a changing climate.

www.beginningwithhabitat.org







Conserved Lands

// Fee and Easement Conservation Land

Habitat Blocks

Comprehensive Plan Review Criteria Rule (DACF Chapter 208) requires blocks >500 acres be considered important natural resources for town comprehensive planning.

0-500 Acres

500 + Acres

Development Buffer

Habitat Connectors

Likely Road Crossing Areas for Wildlife

TOWNSHIP BOUNDARIES - ME
Office of GIS (2021)
IMPERVIOUS CCAP NOAA impervious land cover (2022)
HYDROLOGY - US Geological
Survey (2016)
UNDEVELOPED HABITAT BLOCKS &
CONNECTORS - ME Dep of Inland
Fisheries and Wildlife (2020)
ROAD STREAM CROSSINGS - ME
Dep. of Inland Fisheries and
Wildlife (2022)

CONSERVATION LANDS -ME Dept of Ag., Cons., and For., Land Use Planning Comm'n, ME Dep. of Inland Fisheries and Wildlife (2024)