


GENERAL NOTES:

- I. SCALES NOTED ARE APPLICABLE TO FULL SIZE (24"X36") DRAWINGS ONLY. SCALE REDUCED DRAWINGS ACCORDINGLY.
- 2. NORTH AS SHOWN HEREON IS REFERENCED TO GRID NORTH. NAD83 MAINE STATE PLANES, WEST ZONE, US
- 3. ELEVATIONS AS SHOWN HEREON ARE REFERENECED TO NAD 83.
- 4. EXISITNG TOPOGRAPHIC AND PLANIMETRIC SURVEY INFORMATION AS SHOWN HEREON IS THE RESULT OF AERIAL TOPOGRAPHIC MAPPING COMPLETED BY PHOTOGRAMMETRIC TECHNOLOGY, INC. DEVELOPED FROM AERIAL PHOTOGRAPHY COMPLETED BY PHOTOGRAMMETRIC TECHNOLOGY. INC.
- 5. ENVIRONMENTAL RESOURCE MAPPING (WETLANDS, STREAMS, VERNAL POOLS, ETC.) AS SHOWN HEREON BY TETRA
- 6. PROPERTY LINES AS SHOWN HEREON ARE THE RESULT OF LINES SURVEYED BY KENNEBEC RIVER COMPANY, INC.
- 7. INVERTS SHOWN ON PROPOSED CULVERTS MAY BE ADJUSTED BASED ON FIELD CONDITIONS.

Revision/Issue





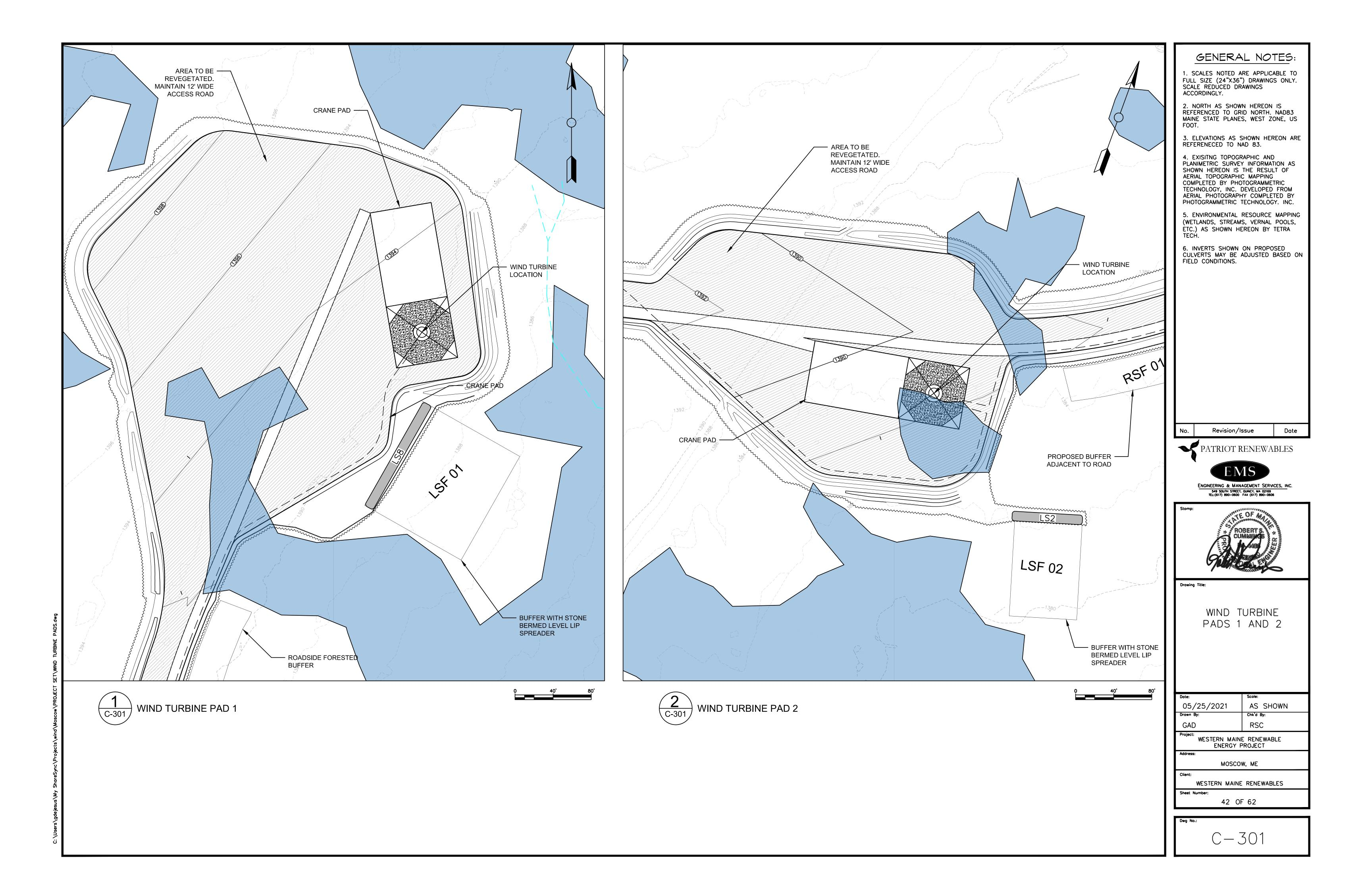
WIND TURBINE PADS/ O&M BUILDING AND ACCESS ROAD/ SUBSTATION PAD

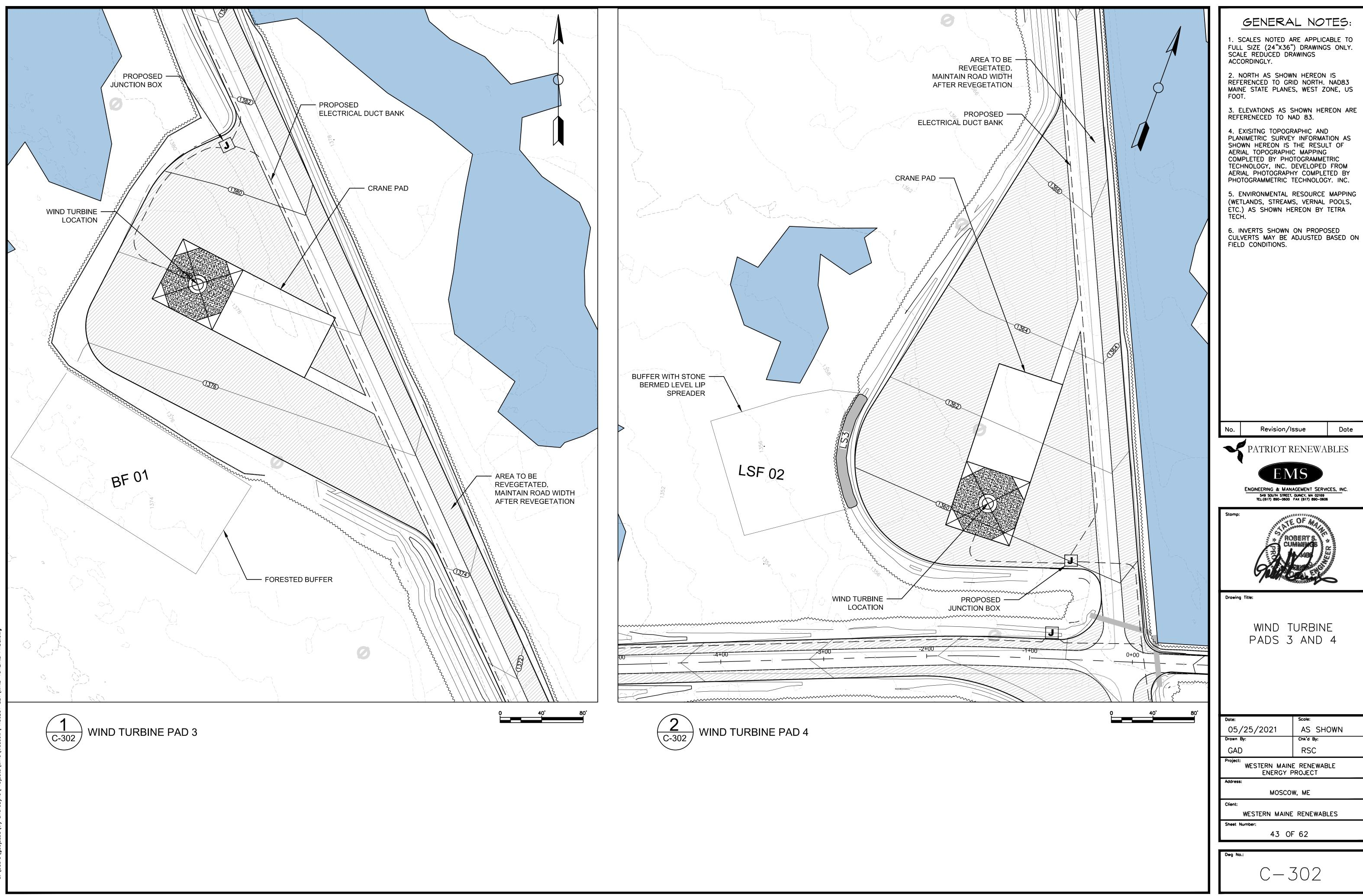
INDEX SHEET

| MOSCOW, ME | | |
|------------|--|--|
| | | |
| | | |
| | | |

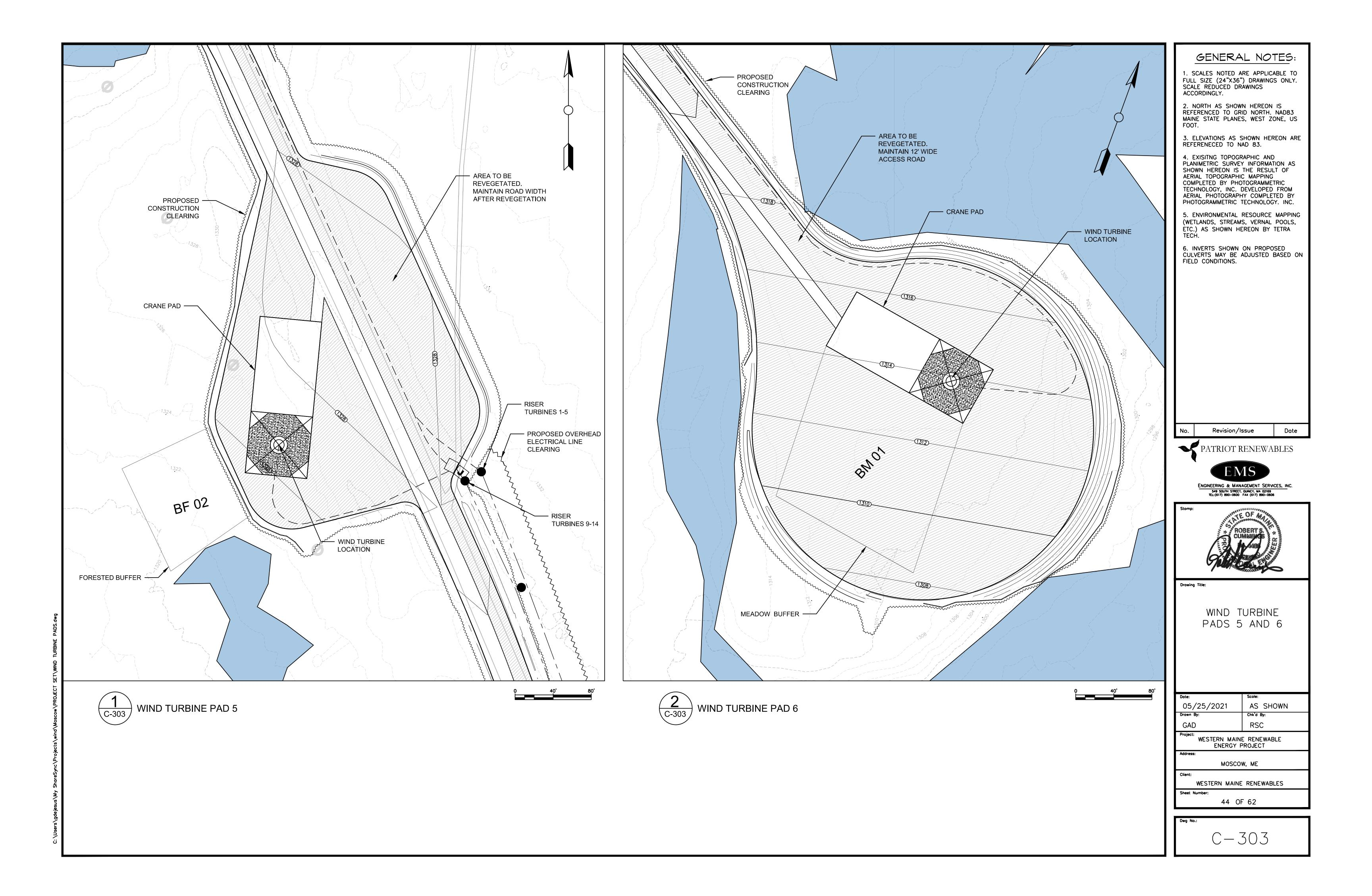
41 OF 62

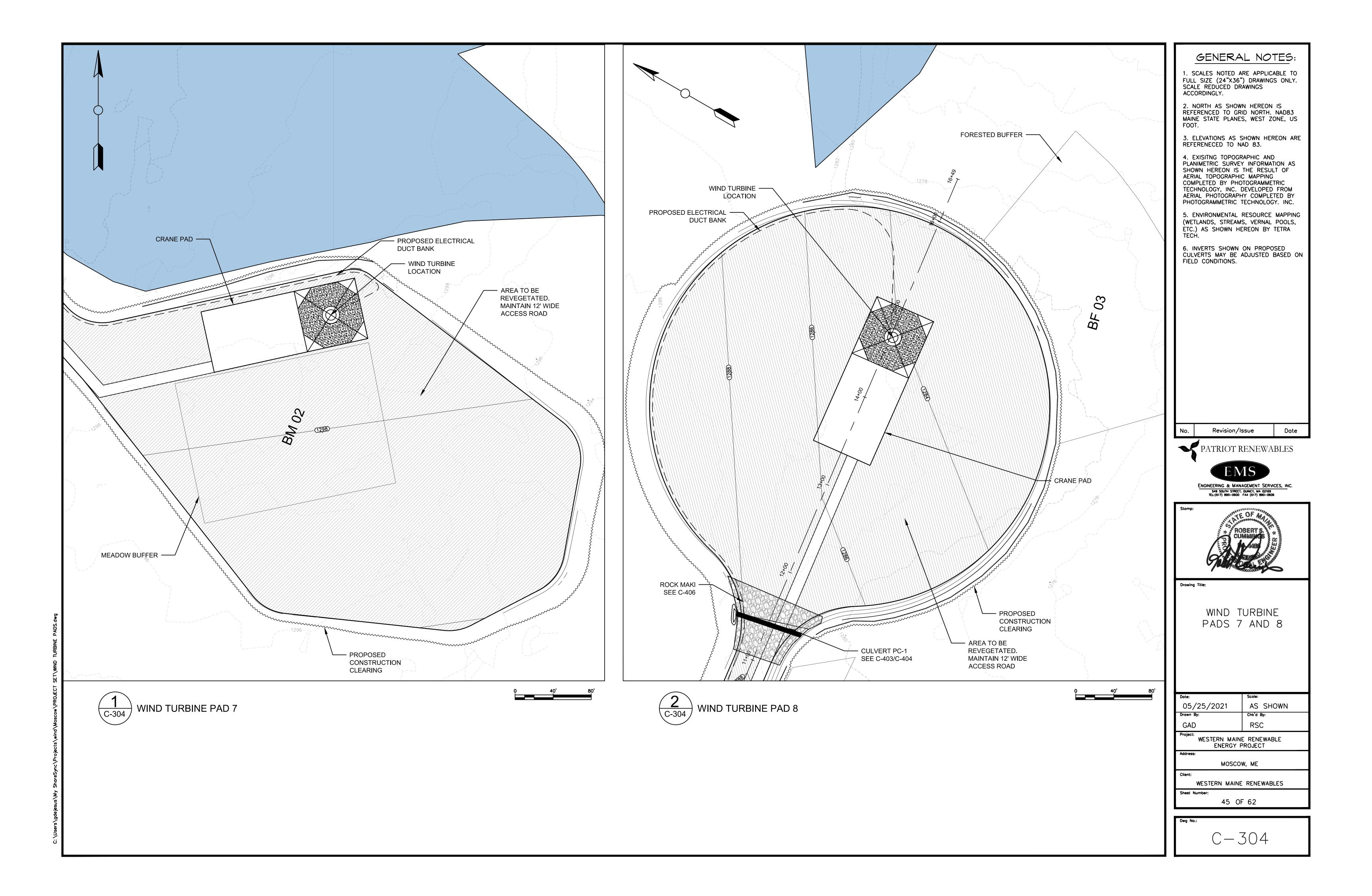
C - 300

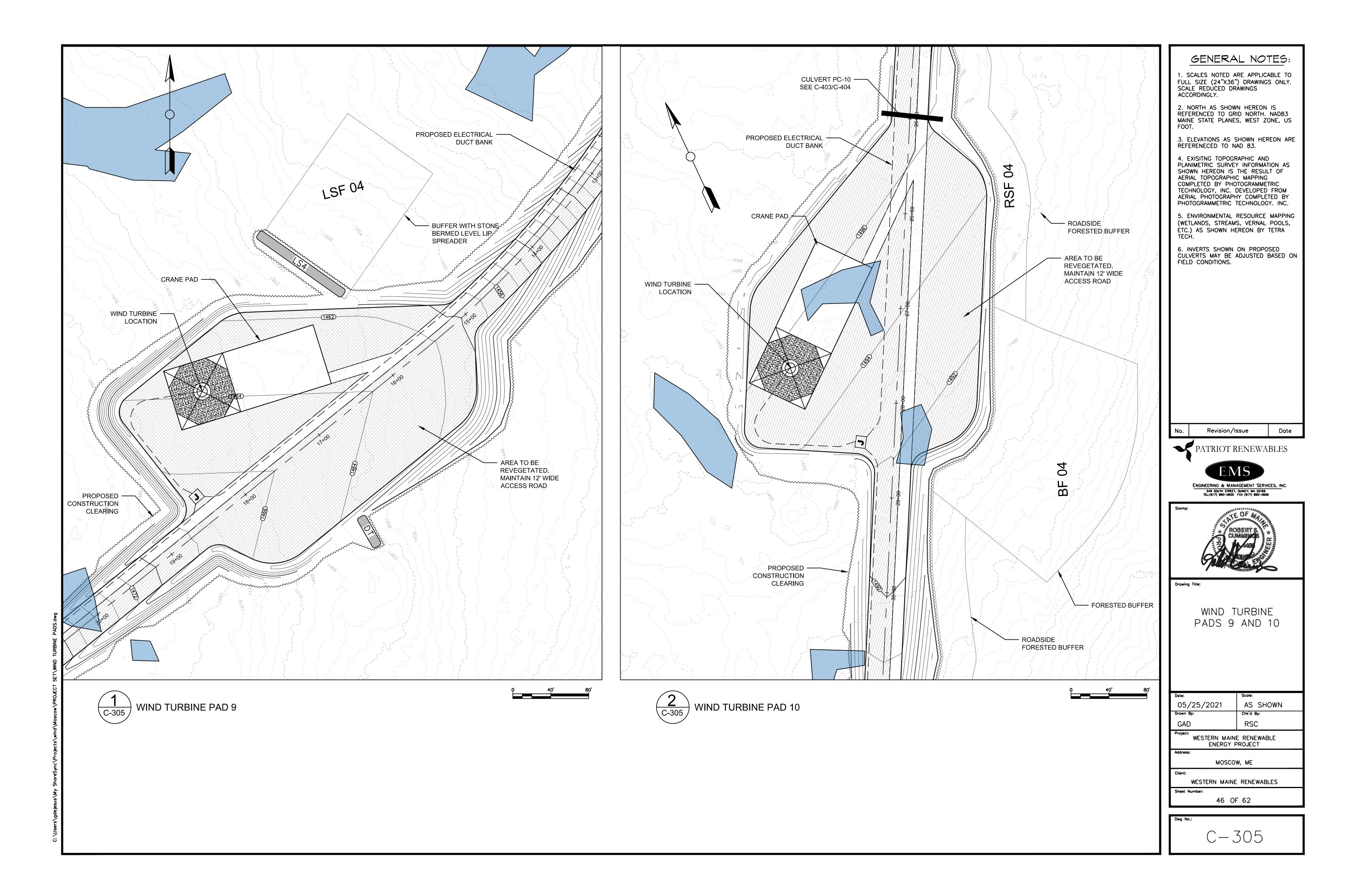


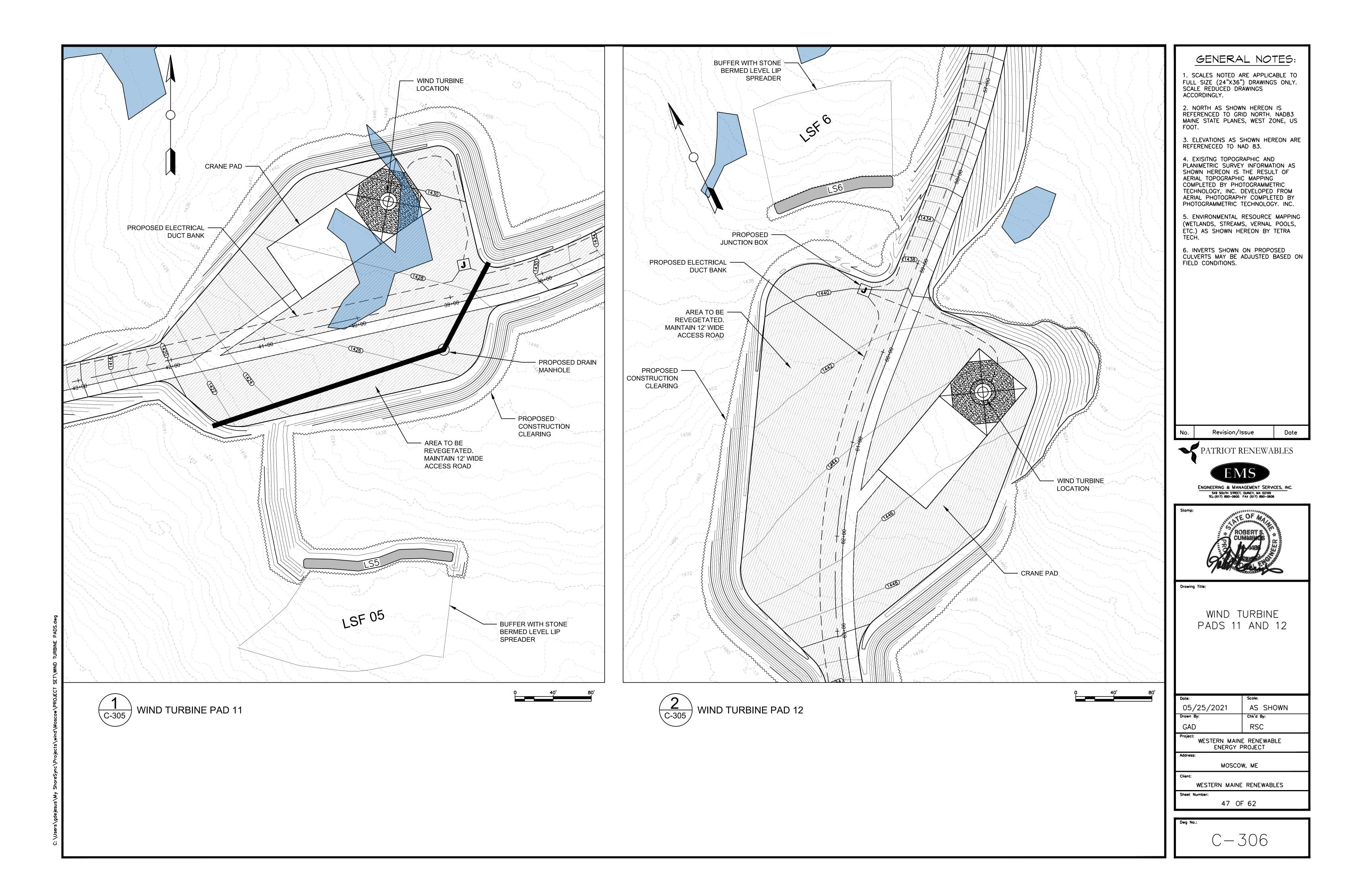


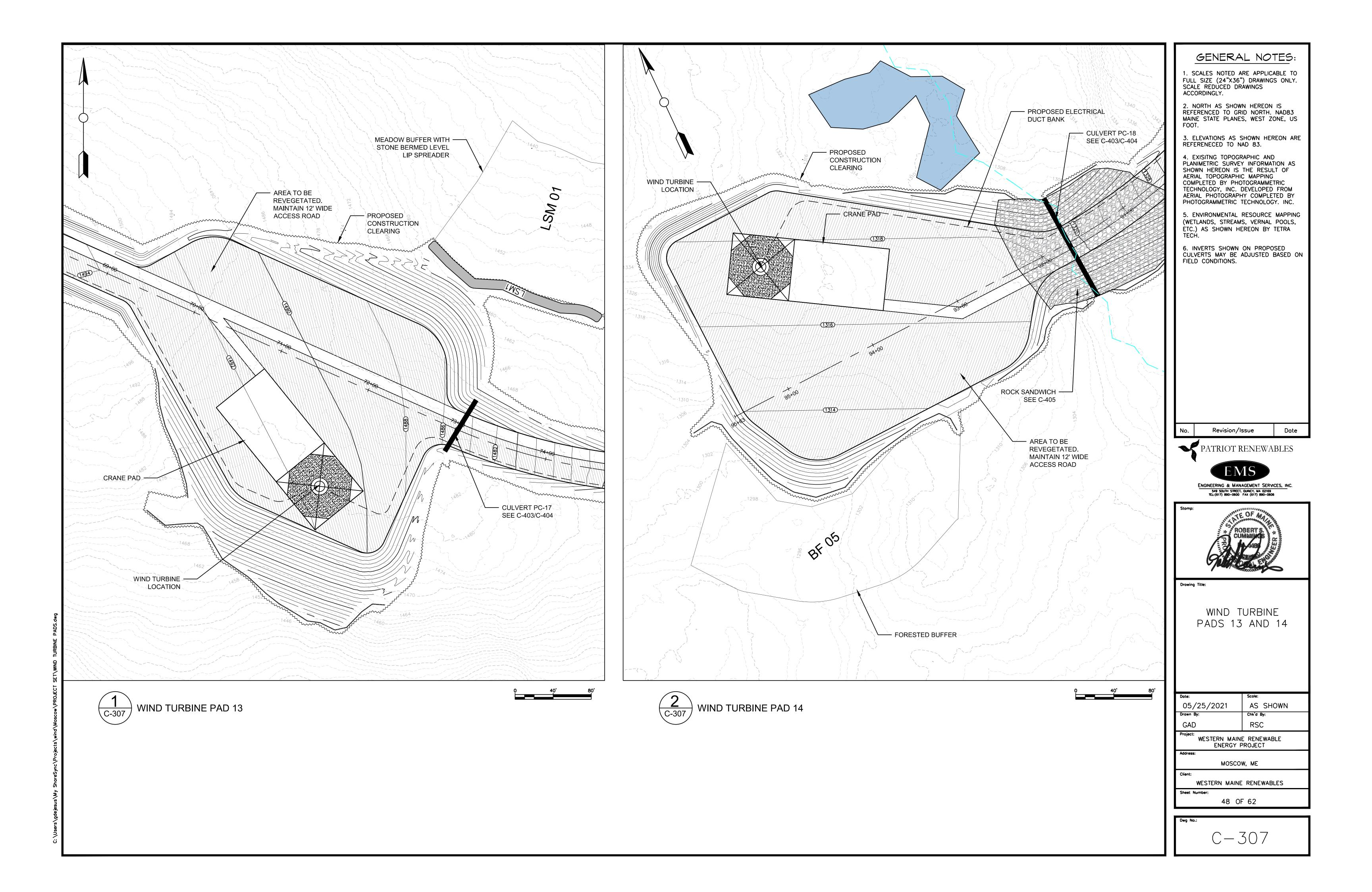
| Date: | Scale: |
|-------------|-----------|
| 05/25/2021 | AS SHOWN |
| Drawn By: | Chk'd By: |
| GAD | RSC |
| Desire etc. | · |

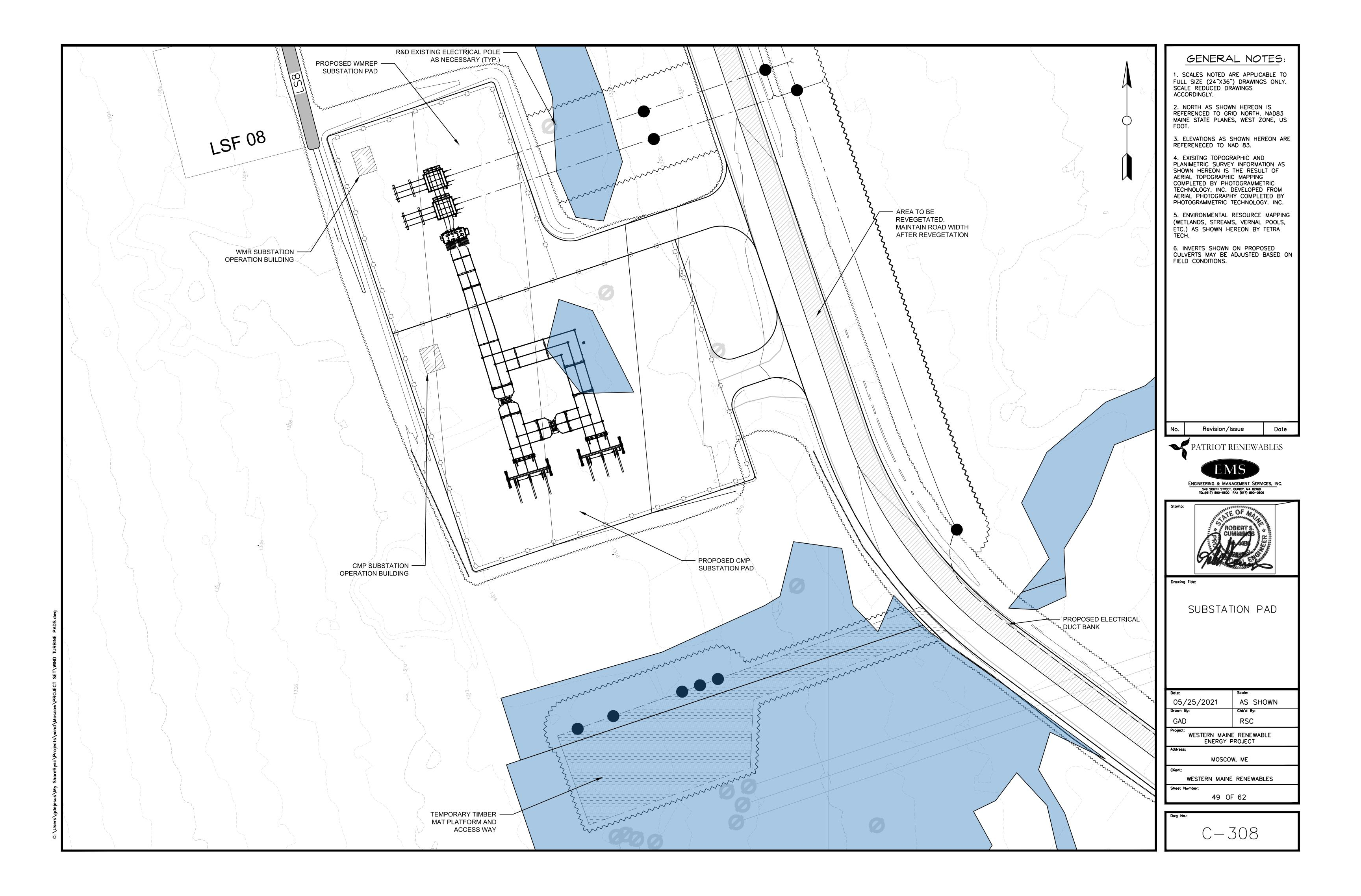


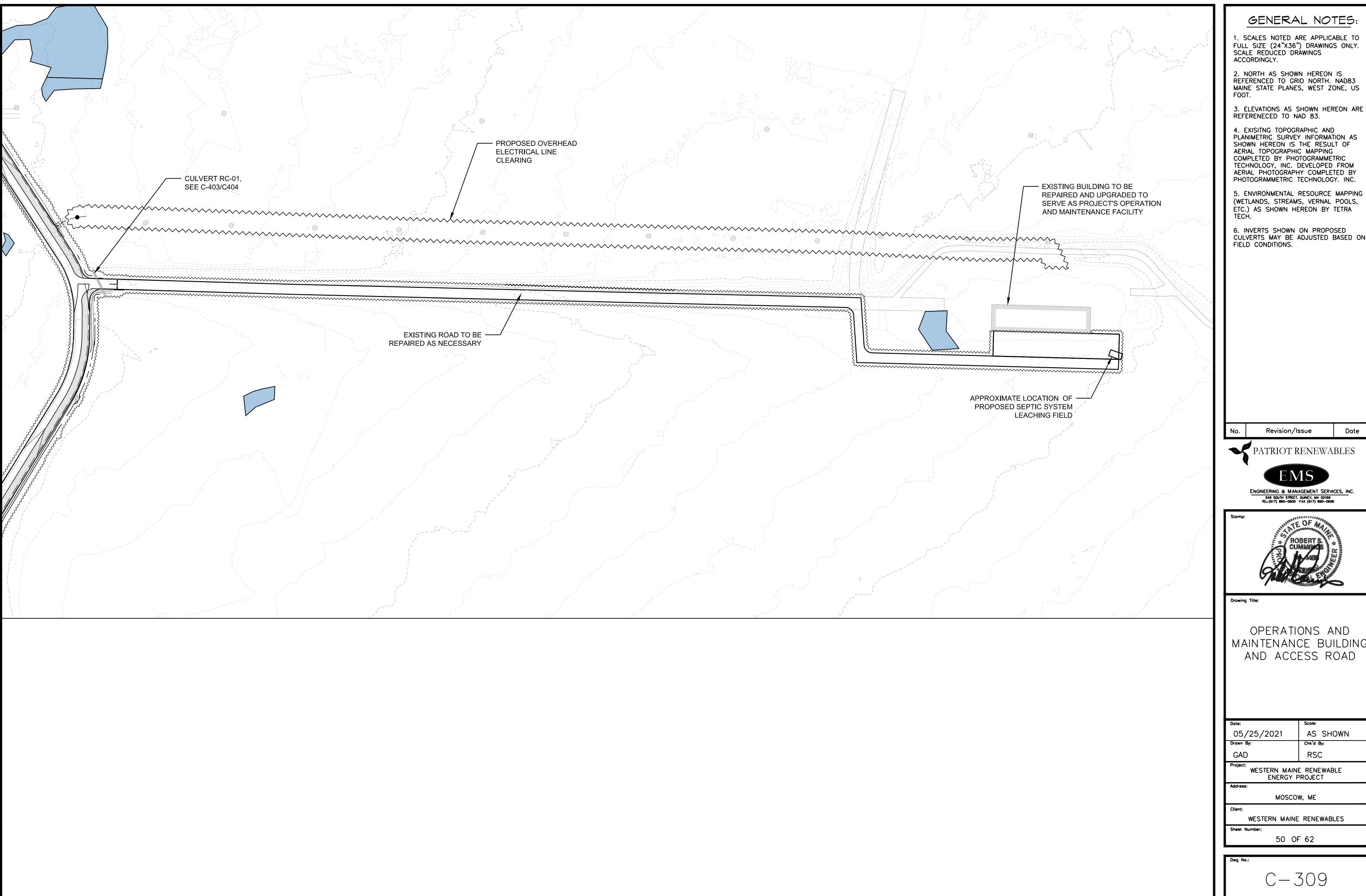













FULL SIZE (24"X36") DRAWINGS ONLY. SCALE REDUCED DRAWINGS

MAINE STATE PLANES, WEST ZONE, US

PLANIMETRIC SURVEY INFORMATION AS SHOWN HEREON IS THE RESULT OF

5. ENVIRONMENTAL RESOURCE MAPPING (WETLANDS, STREAMS, VERNAL POOLS,

6. INVERTS SHOWN ON PROPOSED CULVERTS MAY BE ADJUSTED BASED ON FIELD CONDITIONS.



OPERATIONS AND MAINTENANCE BUILDING

| Date: | Scale: |
|------------|-----------|
| 05/25/2021 | AS SHOWN |
| Drawn By: | Chk'd By: |
| GAD | RSC |
| Project: | |