

Map 3 Forested Viewshed for Blade Tips


Silver Maple Wind Project

GIS viewshed mapping is a preliminary means of visual analysis. While beneficial for preliminary orientation and investigation, because of data assumptions and omissions, viewshed maps are not a definitive indication of visibility. Potential visibility needs to be confirmed through field investigation and other visualization techniques.



Silver Maple Turbines

Number of Blade Tips Visible




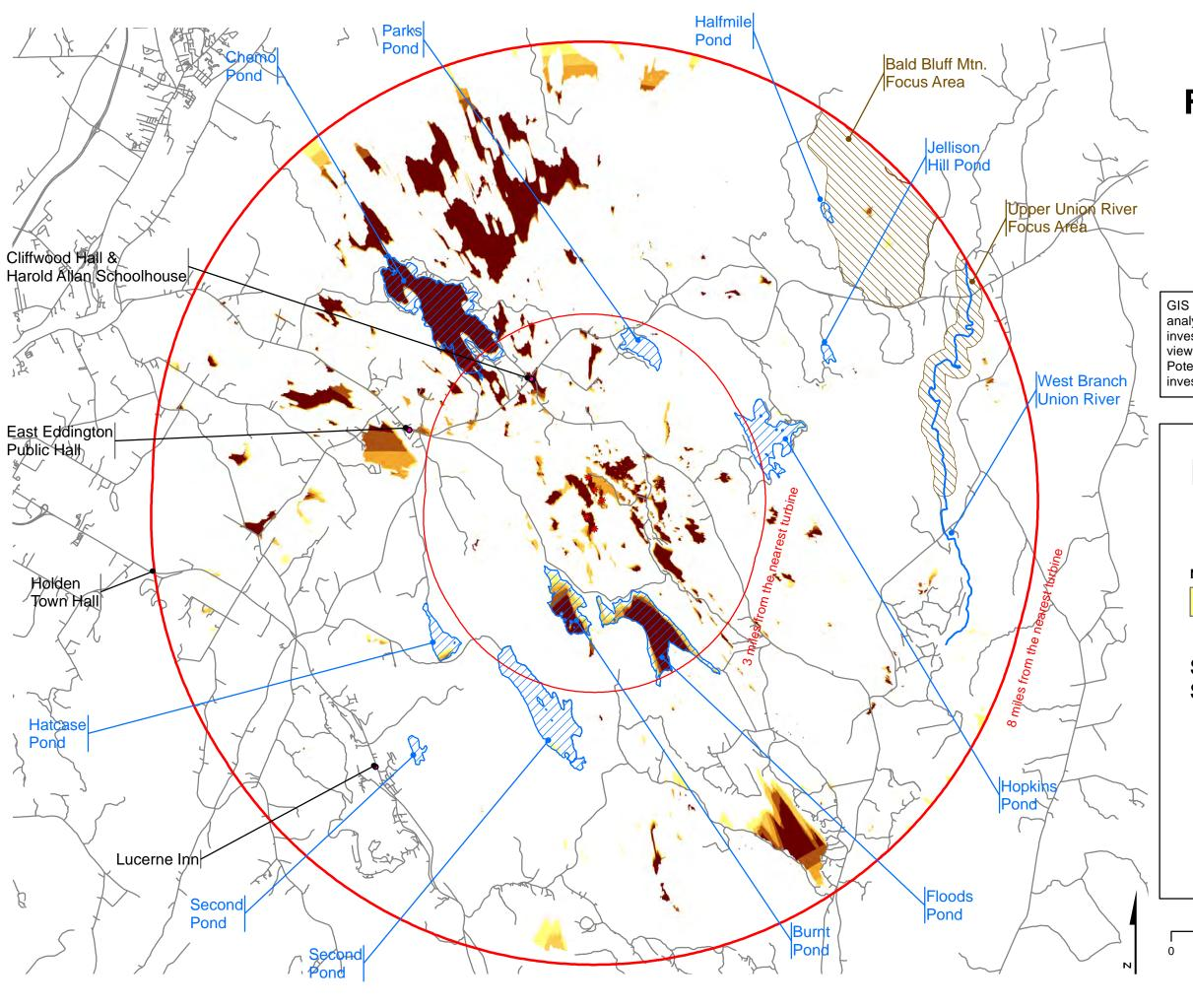
Scenic Resources of State or National Significance

Great Ponds & Rivers

National Register
of Historic Places

Other Outstanding Natural Feature





Map 4 Forested Viewshed for Turbine Hubs


Silver Maple Wind Project

GIS viewshed mapping is a preliminary means of visual analysis. While beneficial for preliminary orientation and investigation, because of data assumptions and omissions, viewshed maps are not a definitive indication of visibility. Potential visibility needs to be confirmed through field investigation and other visualization techniques.



Silver Maple Turbines

Number of Blade Tips Visible



Scenic Resources of State or National Significance

Great Ponds & Rivers

National Register of Historic Places

Other Outstanding Natural Feature

