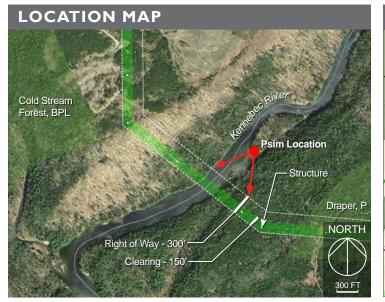
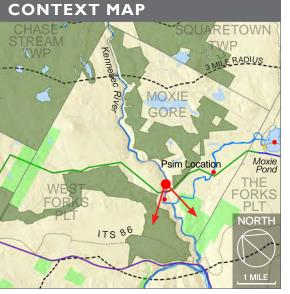
PHOTOSIMULATION 32: KENNEBEC GORGE PICNIC AREA Looking Southwest, 3 Structure Option

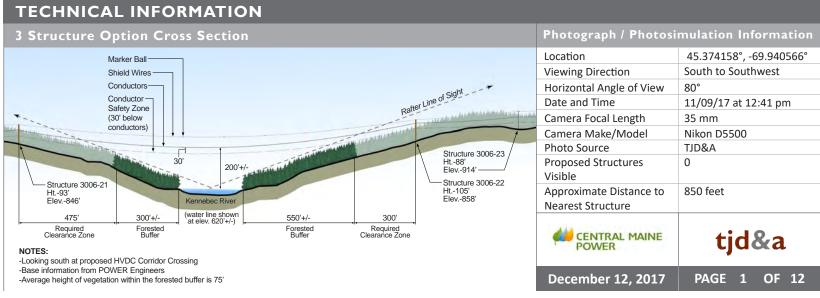




Proposed Conditions: Panoramic view looking from south to southwest from a point 750' +/- north of the proposed HVDC transmission line crossing of the Kennebec River near a rafting company picnic area. The closest structure, screened by vegetation in this view, is 850' +/- to the south. Conductors, approximately 200' above the river, will be visible to recreational boaters for approximately 1,600' approaching the crossing. Marker balls will be visible on the shield wires and conductors.









PHOTOSIMULATION 32A: KENNEBEC GORGE PICNIC AREA Looking Southwest, 3 Structure Option



Existing Conditions: Normal view looking south from a picnic area on the Kennebec River.

December 12, 2017



PHOTOSIMULATION 32B: KENNEBEC GORGE PICNIC AREA Looking Southwest, 3 Structure Option



Proposed Conditions: Normal view looking south from a point 750' +/- north of the proposed HVDC transmission line crossing of the Kennebec River near a picnic area. The closest structure, screened by vegetation in this view, is 850' +/- to the south. Conductors over the river will be visible to recreational boaters for approximately 1,600' approaching the crossing.



PHOTOSIMULATION 32C: KENNEBEC GORGE PICNIC AREA Looking Southwest, 3 Structure Option



Existing Conditions: Normal view looking southwest from a picnic area on the Kennebec River.

December 12, 2017

PAGE 4 OF 12



PHOTOSIMULATION 32D: KENNEBEC GORGE PICNIC AREA Looking Southwest, 3 Structure Option



Proposed Conditions: Normal view looking southwest from a point 750' +/- north of the proposed HVDC transmission line crossing of the Kennebec River near picnic area. The closest structure, screened by vegetation in this view, is 850' +/- to the south. Conductors over the river will be visible to recreational boaters for approximately 1,600' approaching the crossing.



PHOTOSIMULATION 32F: KENNEBEC GORGE PICNIC AREA Looking Southwest, 3 Structure Option



Existing Conditions: Normal view looking southwest from a picnic area on the Kennebec River.

December 12, 2017

PAGE 6 OF 12

CLEAN ENERGY CONNECT

PHOTOSIMULATION 32G: KENNEBEC GORGE PICNIC AREA Looking Southwest, 3 Structure Option



Proposed Conditions: Normal view looking southwest from a point 750' +/- north of the proposed HVDC transmission line crossing of the Kennebec River near picnic area. The closest structure, screened by vegetation in this view, is 850' +/- to the south. Conductors over the river will be visible to recreational boaters for approximately 1,600' approaching the crossing.

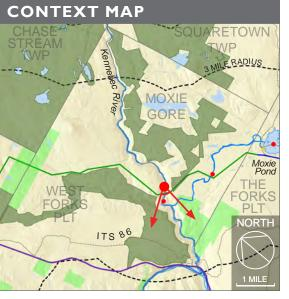
PHOTOSIMULATION 33: NORTH OF PICNIC AREA, 3 Structure Option

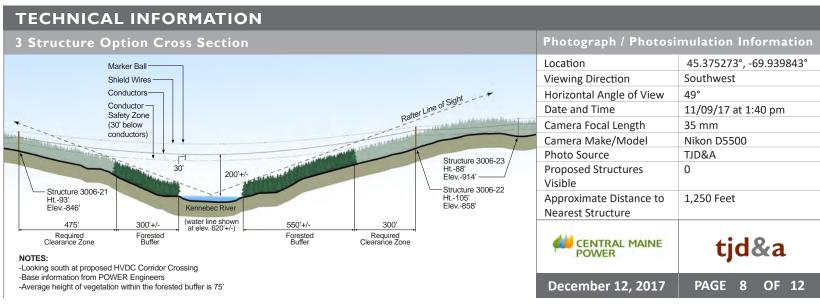




Proposed Conditions: Panoramic view looking southwest from a point 1,150' +/- north of the proposed HVDC transmission line crossing of the Kennebec River, north of a picnic area. The closest structure, screened by vegetation in this view, is 1,250' +/- to the southwest. Conductors, approximately 200' above the river, will be visible to recreational boaters for approximately 1,600' approaching the crossing. Marker balls will be visible on the shield wires and conductors.







PHOTOSIMULATION 33A: NORTH OF PICNIC AREA, 3 Structure Option





Existing Conditions: Normal view looking southwest on the Kennebec River, north of the picnic area.

December 12, 2017

PHOTOSIMULATION 33B: NORTH OF PICNIC AREA, 3 Structure Option





Proposed Conditions: Normal view looking southwest from a point 1,150' +/- north of the proposed HVDC transmission line crossing of the Kennebec River, north of the picnic area. The closest structure, screened by vegetation in this view, is 1,250' +/- to the southwest. Conductors over the river will be visible to recreational boaters for approximately 1,600' approaching the crossing.

December 12, 2017

PHOTOSIMULATION: 33C NORTH OF PICNIC AREA, 3 Structure Option





Existing Conditions: Normal view looking southwest from the Kennebec River, north of the picnic area.

December 12, 2017

PAGE 11 OF 12

PHOTOSIMULATION 33D: FROM NORTH OF PICNIC AREA, 3 Structure Option





Proposed Conditions: Normal view looking southwest from the Kennebec River toward the proposed HVDC transmission line conductors and marker balls. Structures would be screened from view by vegetation. Conductors over the river will be visible to recreational boaters for approximately 1,600' approaching the crossing.

December 12, 2017

PAGE 12 OF 12