






Photograph 1: View looking southwest from the summit observation tower on Coburn Mountain. The Project is not located within this southwest field of view and therefore will not be visible when looking in this direction.




Photograph 2: View looking northeast from the summit observation tower on Coburn Mountain. The Project will not be visible looking in this direction due to foreground vegetation.



Photograph 3: Panoramic view looking southeast from the summit observation tower on Coburn Mountain. The closest portion of the proposed 150' wide corridor clearing will be visible in the mid-ground on the west side of Johnson Mountain approximately 1.2 miles from this viewpoint. See Photosimulation 44 in Appendix D for leaf-off / snow-cover.





Photograph 4: Panoramic view looking southwest from the summit observation tower on Coburn Mountain. The closest portion of the proposed 150' wide corridor clearing will be visible approximately 3.5 miles from this viewpoint.




Photograph 5: View looking southwest at the start of the decent along the summit snowmobile trail on Coburn Mountain. The Project will not be visible in this area due to foreground evergreen vegetation.



Photograph 6: View looking south along the summit snowmobile trail descending down Coburn Mountain. The Project will not be visible in this area due to foreground evergreen vegetation.






Photograph 7: Panoramic view looking east from a cleared area mid-way up Coburn Mountain. The Project will not be visible in this area due to foreground evergreen vegetation.



Photograph 8: View looking northwest toward communication structures in the cleared area mid-way up Coburn Mountain.



Photograph 9: View looking east along the lower snowmobile trail descending down Coburn Mountain on Weyerhaeuser land. A glimpse of the Project may be minmally visible through openings in vegetation while descending in this area.






Photograph 10: Panoramic view looking west towards the Project from a local snowmobile trail on Judd Road on Weyerhaeuser land. The southern portion of Coburn Mountain is visible in the background. Tops of structures and conductors may be visible above the foreground harvested area and mid-ground vegetation.



Photograph 11: View looking south along a local snowmobile and ATV trail on Judd Road on Weyerhaeuser land, from a point within the proposed new HVDC corridor.



Photograph 12: View looking south along Judd Road on Weyerhaeuser land from a point within the proposed new HVDC corridor.