Caruso Exhibit 1 Maps Showing Voter Distribution

NO CMP CORRIDOR

More than **700 Mainers...** Collected signatures from nearly **100,000 voters...** In more than **500 Maine communities** In less than **Three months!**

2021 Citizens' Initiative Effort


Select a race type:

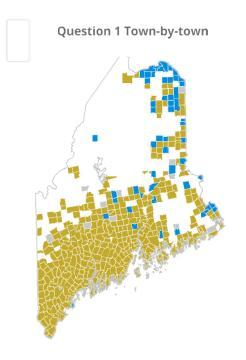
MAINE	PORTLAND	CITY AND TOWN

« Win Source: Associated Press and Portland Press Herald

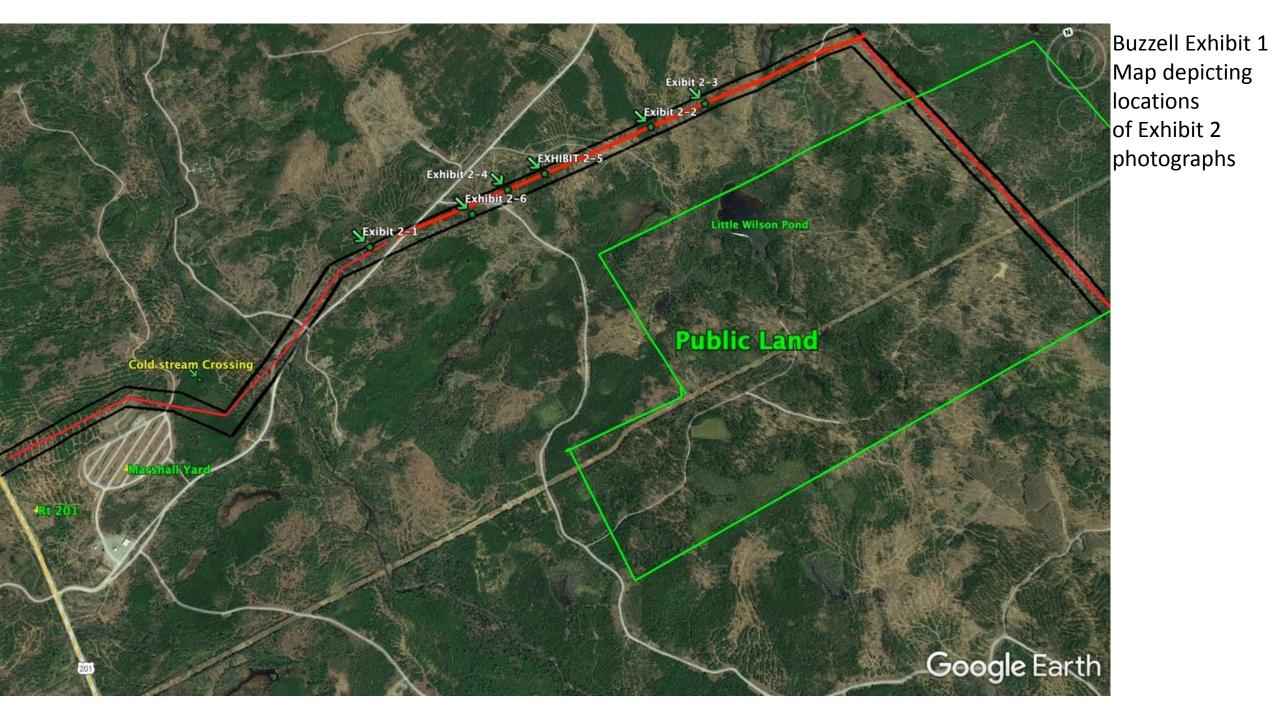
QUESTION 1 - STOP THE NEW ENGLAND POWER LINE CORRIDOR

PRECINCTS REPORTING: 558/571





Logout Q





Buzzell Exhibit 2-1 11-15-21 Photograph: Clearing within 1500 feet of the public lands Cold Stream east to the public lands



Buzzell Exhibit 2-2 11-15-21 Photograph: Clearing within 1500 feet of the public lands Cold Stream east to the public lands



Buzzell Exhibit 2-3 11-15-21 Photograph: Clearing within 1500 feet of the public lands Cold Stream east to the public lands



Buzzell Exhibit 2-4 11-15-21 Photograph: Clearing within 1500 feet of the public lands Cold Stream east to the public lands



Buzzell Exhibit 2-5 11-15-21 Photograph: Clearing within 1500 feet of the public lands Cold Stream east to the public lands



Buzzell Exhibit 2-6 11-15-21 Photograph: Clearing within 1500 feet of the public lands Cold Stream east to the public lands



Buzzell Exhibit 3 Photograph of Jack Pine Cutting October 31, 2021

Buzzell Exhibit 4- Video of Cold Stream CMP Cutting to Waters Edge

Buzzell Exhibit 5-<u>Drone</u> footage- Post Election CMP Cuts

Time, 1:34 is on the East side of 201, it runs to 3:04. This is the North side of Marshall Yard traveling East down to Cold Stream.

Time 6:04 is in the Jack Pine Forest.