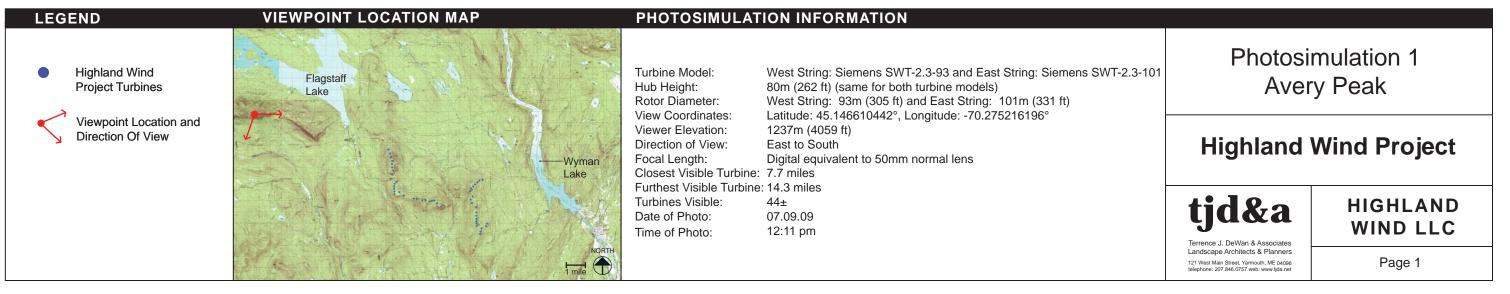
Appendix B



Photosimulation 1: A portion of the panoramic view from Myron Avery Peak on the Appalachian Trail, looking east to southeast toward the proposed Highland Wind Project. The southern end of Flagstaff Lake is seen to the left of Little Bigelow Mountain. Turbines visible from this location would be between 7.7 to 14.3 miles away.



Continued panoramic view from Myron Avery Peak, looking south to southeast toward Carrabassett Valley, Sugarloaf Ski Resort, and Sugarloaf Golf Course. Sugarloaf Regional Airport is visible at left.

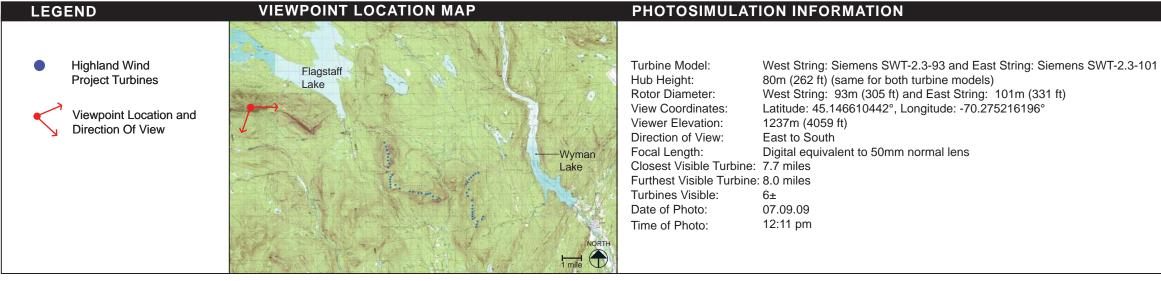




Photosimulation 1: A portion of the panoramic view from Myron Avery Peak on the Appalachian Trail, looking east to southeast toward the proposed Highland Wind Project. Approximately 44 turbines would be visible from this location at distances ranging from 7.7 to 14.3 miles away.



Photosimulation from Avery Peak showing only the 6 turbines that are within 8 miles of the viewer. The Maine Wind Power Law has determined that LURC shall consider insignificant the effects of portions of the development's generating facilities located more than 8 miles from a scenic resource of state or national significance.



Appendix B: Photosimulations Highland Wind Project

Avery Peak 8 mile limit comparison

Highland Wind Project



Landscape Architects & Planners 121 West Main Street, Yarmouth, ME 04096 telephone: 207.846.0757 web: www.tjda.net

HIGHLAND WIND LLC



hold 11"x17" print approximately 17" from eye to replicate actual view.

Terrence J. DeWan & Associates Landscape Architects & Planners 121 West Main Street, Yarmouth, ME 04096 telephone: 207.846.0757 web: www.tjda.net

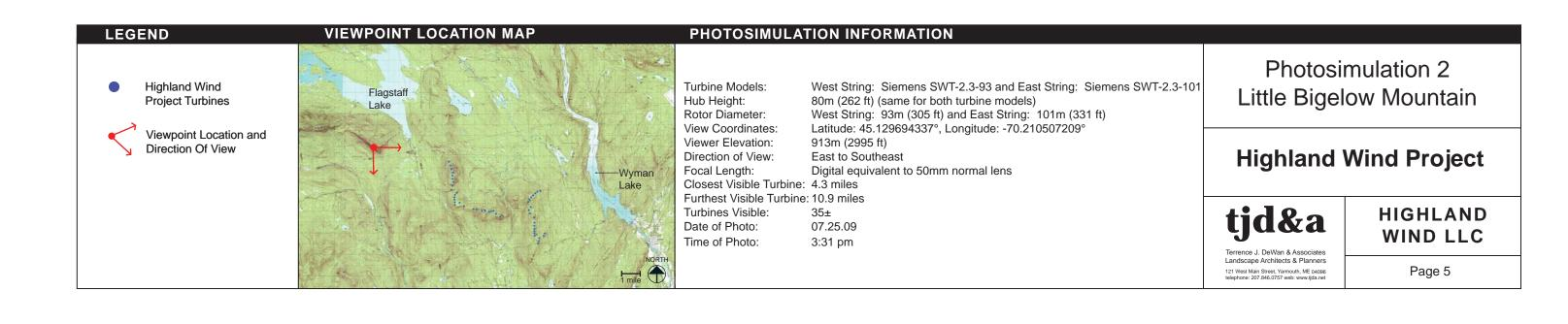


print approximately 17" from eye to replicate actual view.

Terrence J. DeWan & Associates Landscape Architects & Planners 121 West Main Street, Yarmouth, ME 049gs telephone: 207.846.0757 web: www.ijda.net



Photosimulation 2: Panoramic view from the eastern summit of Little Bigelow Mountain on the Appalachian Trail, looking east to southeast toward the proposed Highland Wind Project. Turbines visible from this location would be between 4.3 to 10.9 miles away. The existing 115kV transmission line is visible in the midground as it passes between Little Bigelow Mountain and the northern end of Stewart Mountain.





Terrence J. DeWan & Associates Landscape Architects & Planners 121 West Main Street, Varmouth, ME 04096 telephone: 207.846.0757 web: www.tjda.net



Photosimulation 2A: Normal view from the eastern summit of Little Bigelow Mountain on the Appalachian Trail, looking east to southeast toward the proposed Highland Wind Project. Turbines visible from this location would be between 4.3 to 10.9 miles away. Viewer should hold 11"x17" print approximately 17" from eye to replicate actual view.



Terrence J. DeWan & Associates Landscape Architects & Planners 121 West Main Street, Yarmouth, ME 049gs telephone: 207.846.0757 web: www.ijda.net

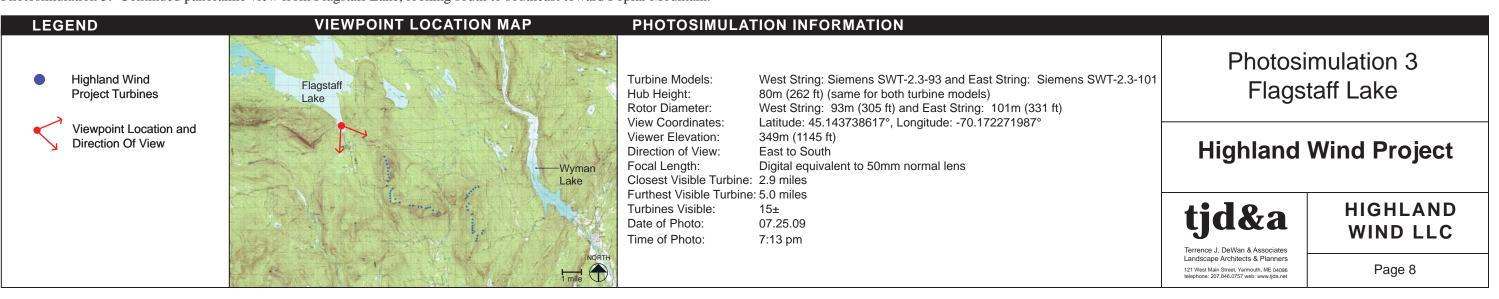
Little Bigelow Mountain Photosimulation 2A



Photosimulation 3: A portion of the panoramic view from Flagstaff Lake in Dead River TWP, 0.13 mile from the east shoreline, looking east to southeast toward the proposed Highland Wind Project on Stewart Mountain.



Photosimulation 3: Continued panoramic view from Flagstaff Lake, looking south to southeast toward Poplar Mountain.







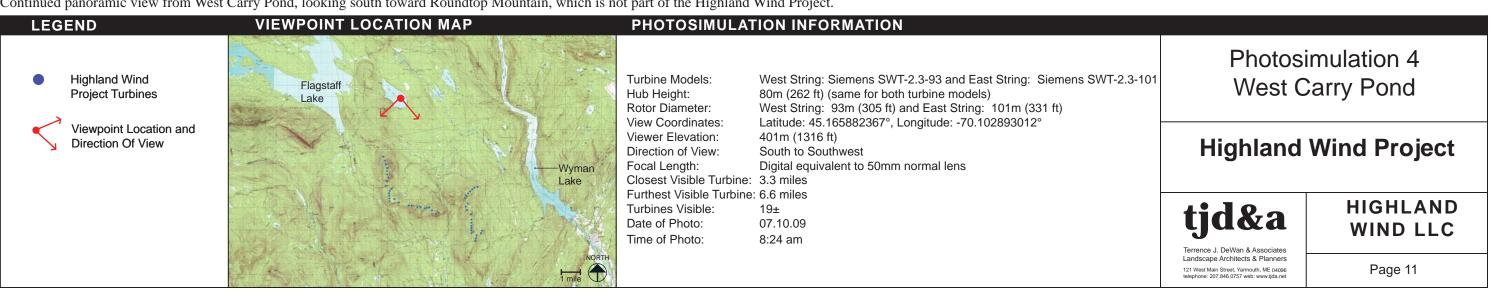
Terrence J. DeWan & Associates Landscape Architects & Planners 121 West Main Street, Yarmouth, ME 04096 telephone: 207.846.0757 web: www.ijda.net



Photosimulation 4: A portion of the panoramic view from West Carry Pond in Carrying Place Town TWP, near the tip of Arnold Point, looking south to southwest toward the proposed Highland Wind Project. Turbines on Stewart Mountain (right of center in photo) visible from this location would be between 3.3 and 5.5 miles away. Additional visible turbines (center in photo) would be between 5.5 and 6.6 miles away.



Continued panoramic view from West Carry Pond, looking south toward Roundtop Mountain, which is not part of the Highland Wind Project.





Terrence J. DeWan & Associates Landscape Architects & Planners 121 West Main Street, Yarmouth, ME 04096 telephone: 207.846.0757 web: www.tjda.net



Photosimulation 4A: Normal view from West Carry Pond, looking south to southwest toward the proposed Highland Wind Project. Turbines visible from this location would be between 3.3 to 6.6 miles away. Viewer should hold 11"x17" print approximately 17" from eye to replicate actual view.

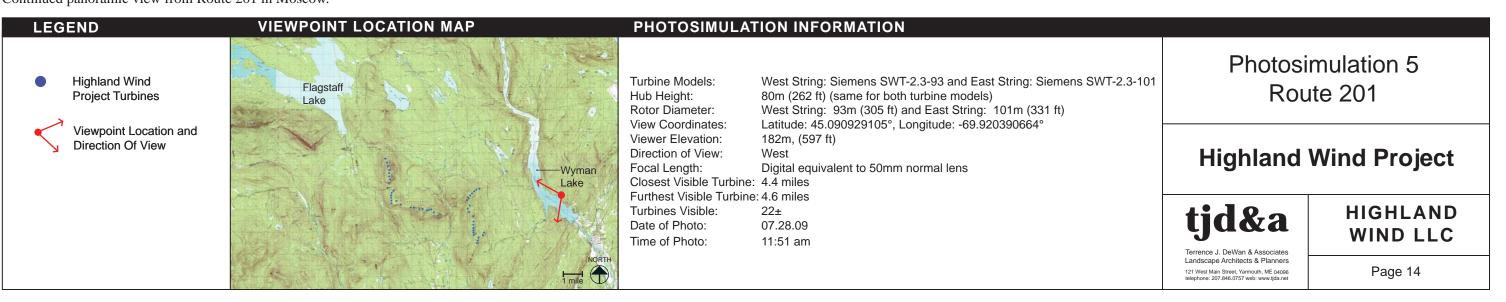
Terrence J. DeWan & Associates Landscape Architects & Planners 121 West Main Street, Yarmouth, ME 04096 telephone: 207.846.0757 web: www.ijda.net



Photosimulation 5: A portion of the panoramic view from Route 201 over Wyman Lake on the Kennebec River in Moscow, 1.1 miles north of the intersection with Pierce Hall Road. View is looking west toward the proposed Highland Wind Project on Burnt Hill (left of center) and Briggs Hill (right). Turbines visible from this location would be between 4.4 to 4.6 miles away.



Continued panoramic view from Route 201 in Moscow.

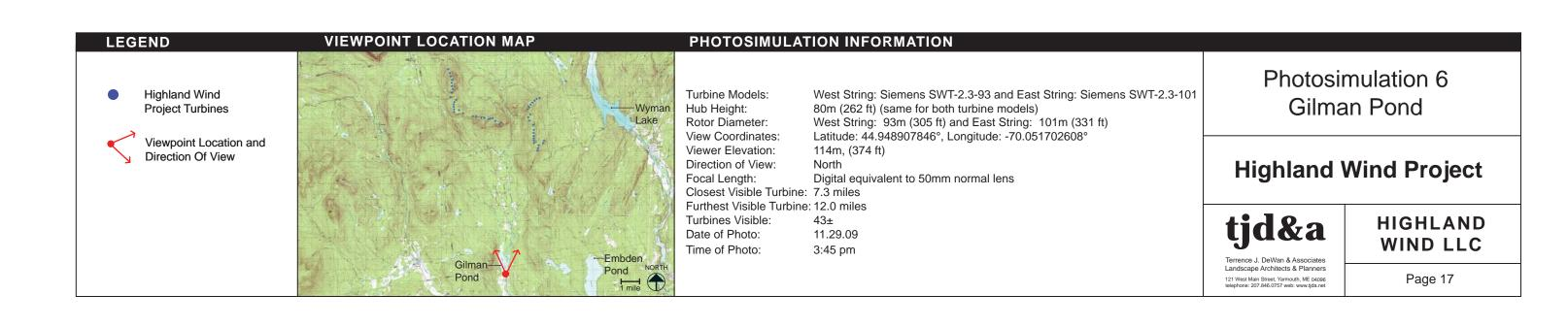








Photosimulation 6: Panoramic view from the southern end of Gilman Pond in New Portland. View is looking north toward the proposed Highland Wind Project on Stewart Mountain, Bald Mountain, Burnt Hill and Briggs Hill. Turbines visible from this location would be between 7.3 to 12.0 miles away.





Existing conditions from the southern end of Gilman Pond in New Portland, looking north toward the location of the proposed Highland Wind Project. Viewer should hold 11"x17" print approximately 17" from eye to replicate actual view.



Gilman Pond Existing Conditions



Terrence J. DeWan & Associates Landscape Architects & Planners 121 West Main Street, Yarmouth, ME 04096 telephone: 207.846.0757 web: www.ijda.net

Photosimulation 6A