


Panorama view looking north toward project site from the southwest portion of Bottle Lake.



Panorama view looking to the northwest towards Almanac Mt., illustrating additional ridges surrounding the lake.

**Exhibit 5: Photo Inventory (Bottle Lake)** 



Panorama view looking south from public boat launch.

**Exhibit 5: Photo Inventory (Bottle Lake)** 



Bottle Lake boat launch.



Looking northwest towards Almanac Mt.



House adjacent to Bottle Lake boat launch area.



View of house near top of Dill Ridge (zoomed photo).



View of Bottle Lake boat launch.



Lake house at the southern end of the lake.

**Exhibit 5: Photo Inventory (Bottle Lake)** 





Powerlines over an inlet / wetland at the northeast end of the lake.



Representative lake house / cottage development along the northern shore.



Representative lake house / cottage development along the northern shore.



Representative lake house / cottage development along the northern shore.



Representative lake house / cottage development along the northern shore.



Lake house development along the western shore. Note that powerlines cross the lake.

**Exhibit 5: Photo Inventory (Bottle Lake)** 





Panorama view from southern shore looking north.



Continuation of panorama view from southern shore looking northeast.







Continuation of panorama view from southern shore looking east.



View looking north / northeast from center of lake. Note that the distant ridgelines are not visible due to intervening topography and trees.

**Exhibit 5: Photo Inventory (Duck Lake)** 

Landworks



Camp development along southern shore.



Camp development along southern shore.



Camp development along southern shore.



View west with Almanac Mountain communications tower popping up above ridge (zoom photo).



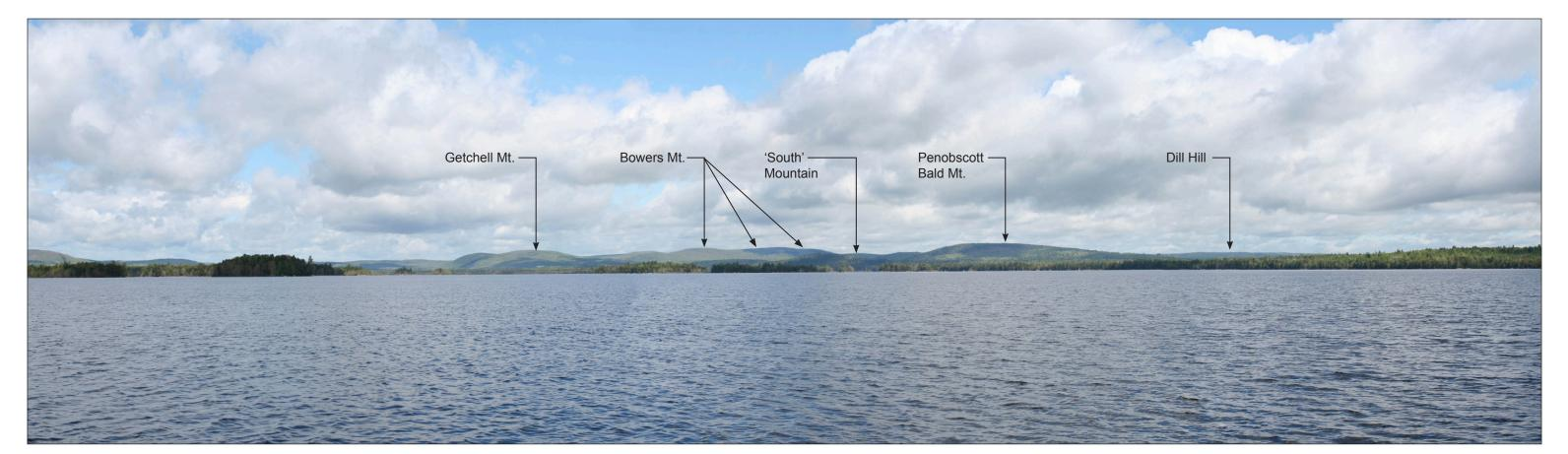
Camp / house development along northern shore.



Public boat launch.

**Exhibit 5: Photo Inventory (Duck Lake)** 





Panorama view looking north toward the project site from the southern end of Junior Lake.



Panorama view looking toward Almanac Mt. from a public camp site, centrally located on the lake east of the "Big Islands."



View of Bottle Lake Stream from Junior Lake.



View of lake house / cottage at the south end of the lake.



Representative lake house / cottage development along the western shore of Junior Lake near Bottle Lake Stream.



View looking northwest towards the "Big Islands."



View from the mouth of Bottle Lake Stream looking east towards logging




Public campsite located east of the "Big Islands" on a peninsula, centrally located on the lake.

**Exhibit 5: Photo Inventory (Junior Lake)** 





Public campsite sign.



Representative lake house and dock development along the western shoreline.




Representative lake house and shoreline development along the western shoreline. Note the private sandy beach with dock and slide.


**Exhibit 5: Photo Inventory (Junior Lake)** 



1/14/11



Panorama view from western shore of western cove looking northeast.



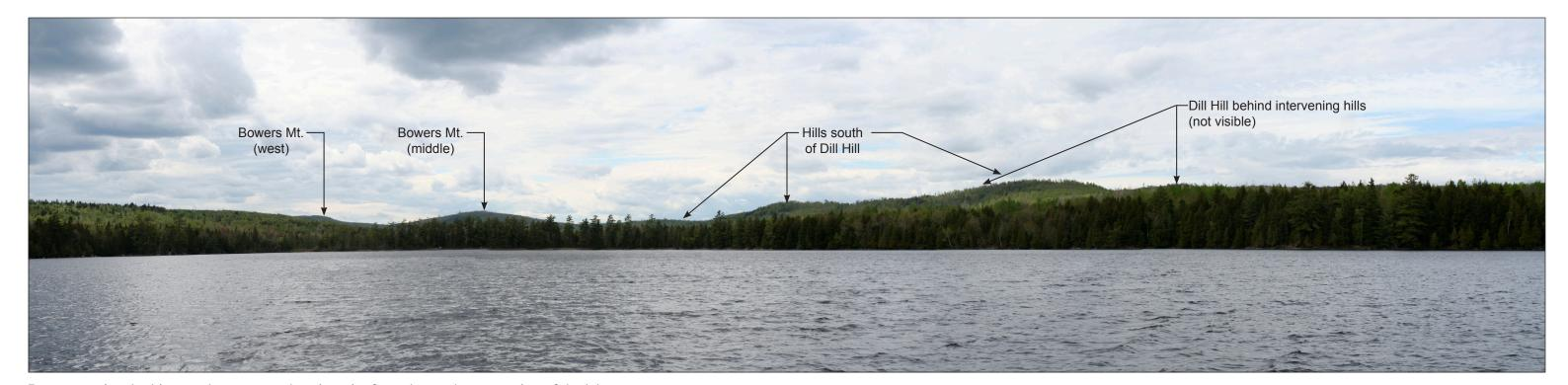
Panorama view from southern shore of western cove looking northeast.

**Exhibit 5: Photo Inventory (Keg Lake)** 

Landwork



Panorama view looking northwest towards project site from the public boat launch.



Panorama view looking northwest toward project site from the northwest portion of the lake.



Panorama view looking north towards "Maine Wilderness Camp" with private boat launch.

**Exhibit 5: Photo Inventory (Pleasant Lake)** 

LandWork



Pleasant Lake boat launch and camping area at south end of the lake.



Campground at public boat launch.





Campground at public boat launch.



View of public boat launch area from lake.



View of logging activity along Bowers Mt. ridge line at northwestern end of lake.

**Exhibit 5: Photo Inventory (Pleasant Lake)** 





View of "Maine Wilderness Camps," a private camp ground with cabins, camping sites, and boat launch.



Pleasant Lake Road / Amazon Road to Pleasant and Scraggly Lakes. This is a maintained gravel, logging road.



Pleasant Lake Road / Amazon Road.

**Exhibit 5: Photo Inventory (Pleasant Lake)** 



1/14/11



Panorama view looking northwest toward project site from canoe / small boat launch.

**Exhibit 5: Photo Inventory (Scraggly Lake)** 



Panorama view looking northwest toward project site from photo simulation site in Hasty Cove.

**Exhibit 5: Photo Inventory (Scraggly Lake)** 

Bowers Wind Project



Active logging roads off of Amazon Rd.



Active logging roads off of Amazon Rd.



Sign for "Hasty Cove" on Amazon Rd. to Scraggly Lake canoe / small boat access.



View from visual simulation site toward boat launch at Hasty Cove.




View to southwest from cove close to Shaw Lake.

**Exhibit 5: Photo Inventory (Scraggly Lake)** 



Bowers Wind Project



Panorama view of Shaw Lake from southern shore.



View of Shaw Lake from logging road along southern shore.




View of stream crossing logging road along southern shore (road impassable to most vehicles due to obstacles / wet areas)



View looking up stream that connects Shaw Lake and Scraggly Lake (requires boat portage)





Panorama view from northeast cove (off Forest Harbor drive) looking northwest.



Road to public boat launch at northern end of lake.



Typical shoreline development.



View from northwest shore looking northeast.



View of private boat house from public boat launch.

**Exhibit 5: Photo Inventory (Sysladopsis Lake)** 

