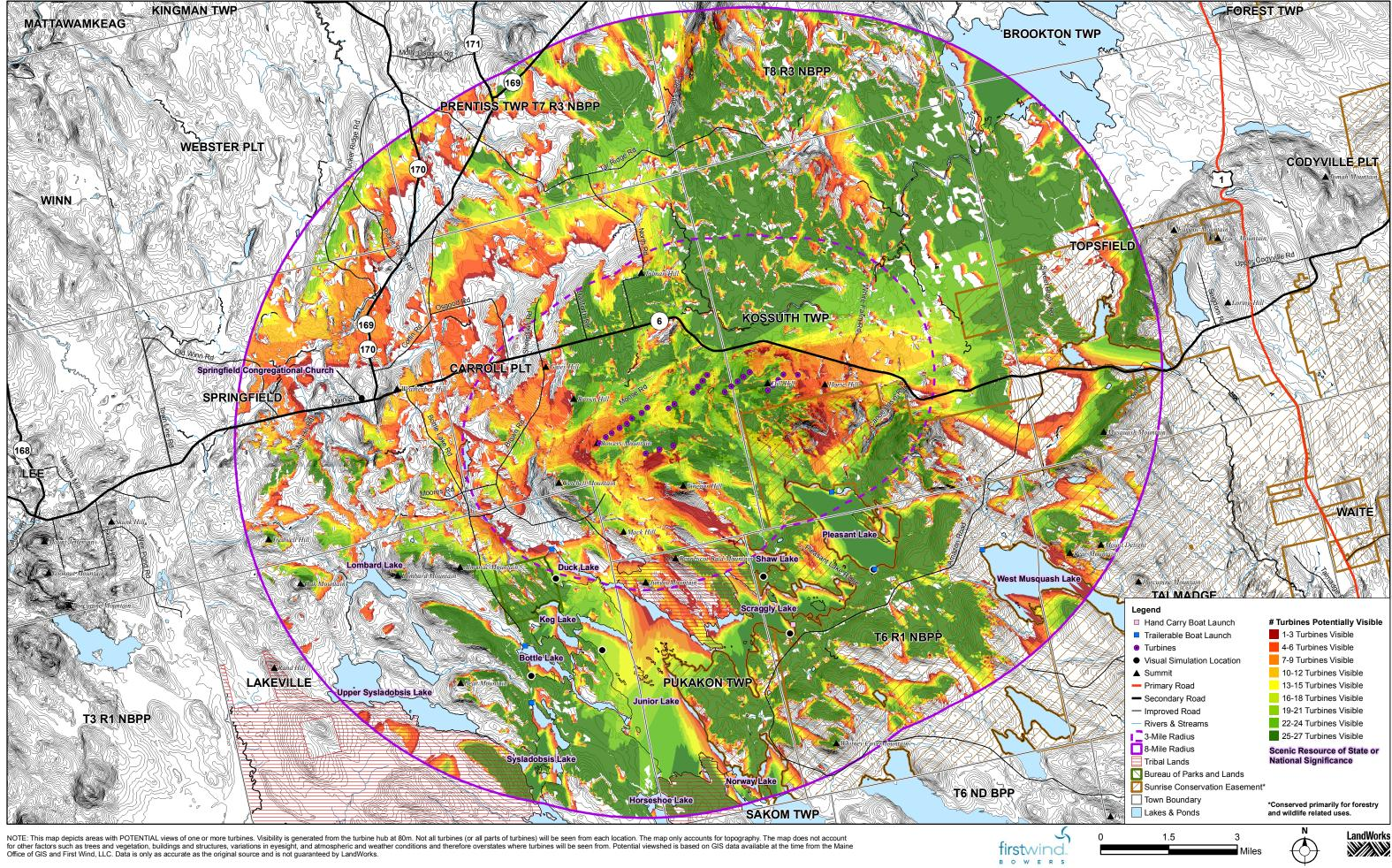


## Exhibit 1: VIEWSHED MAP (topography only/from the tip) | Bowers Wind Project

Drawn by: NS Date: 1.14.11



## Exhibit 2: VIEWSHED MAP (topography only/from the hub) | Bowers Wind Project

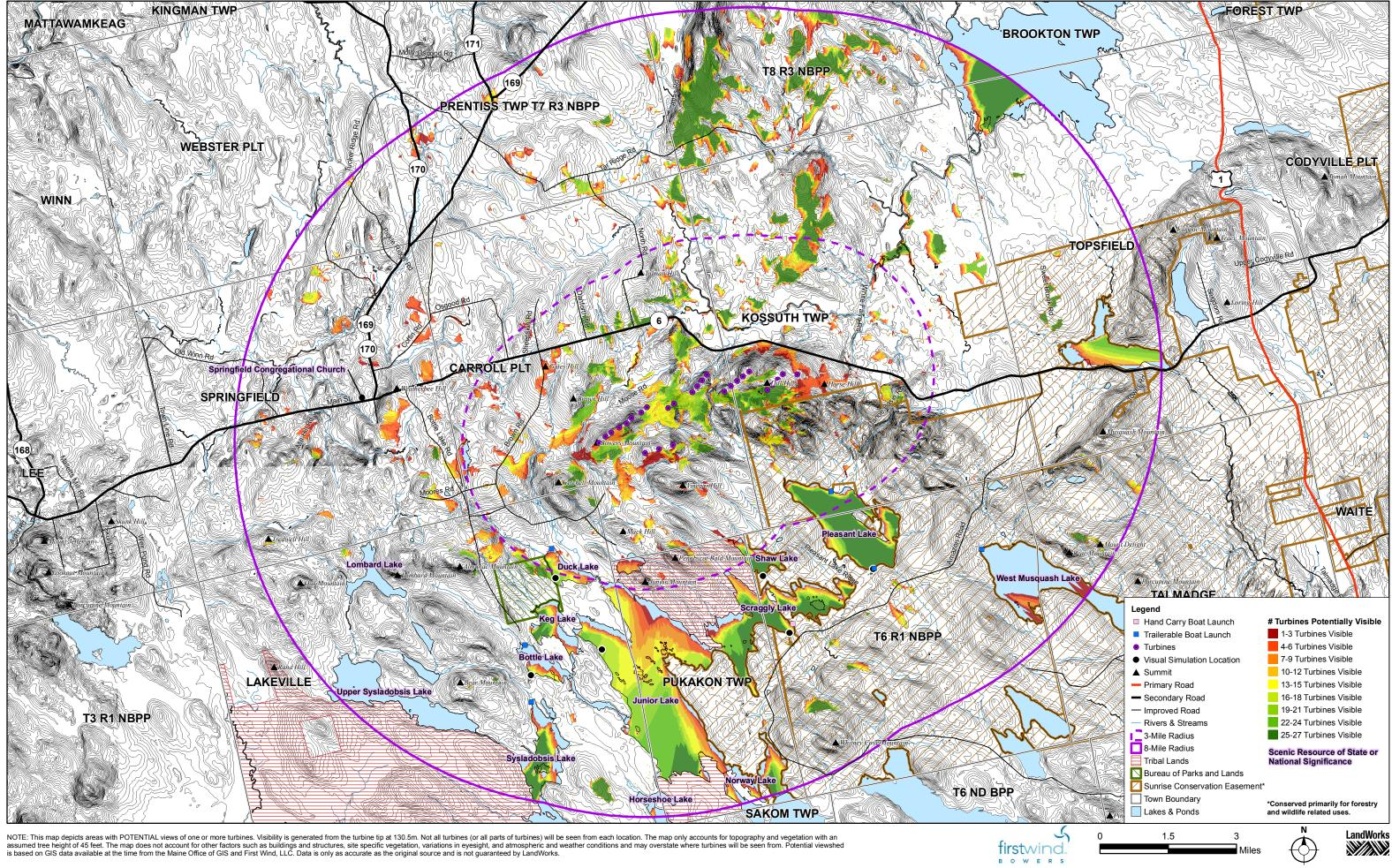


Exhibit 3: VIEWSHED MAP (topography and vegetation/from the tip) | Bowers Wind Project

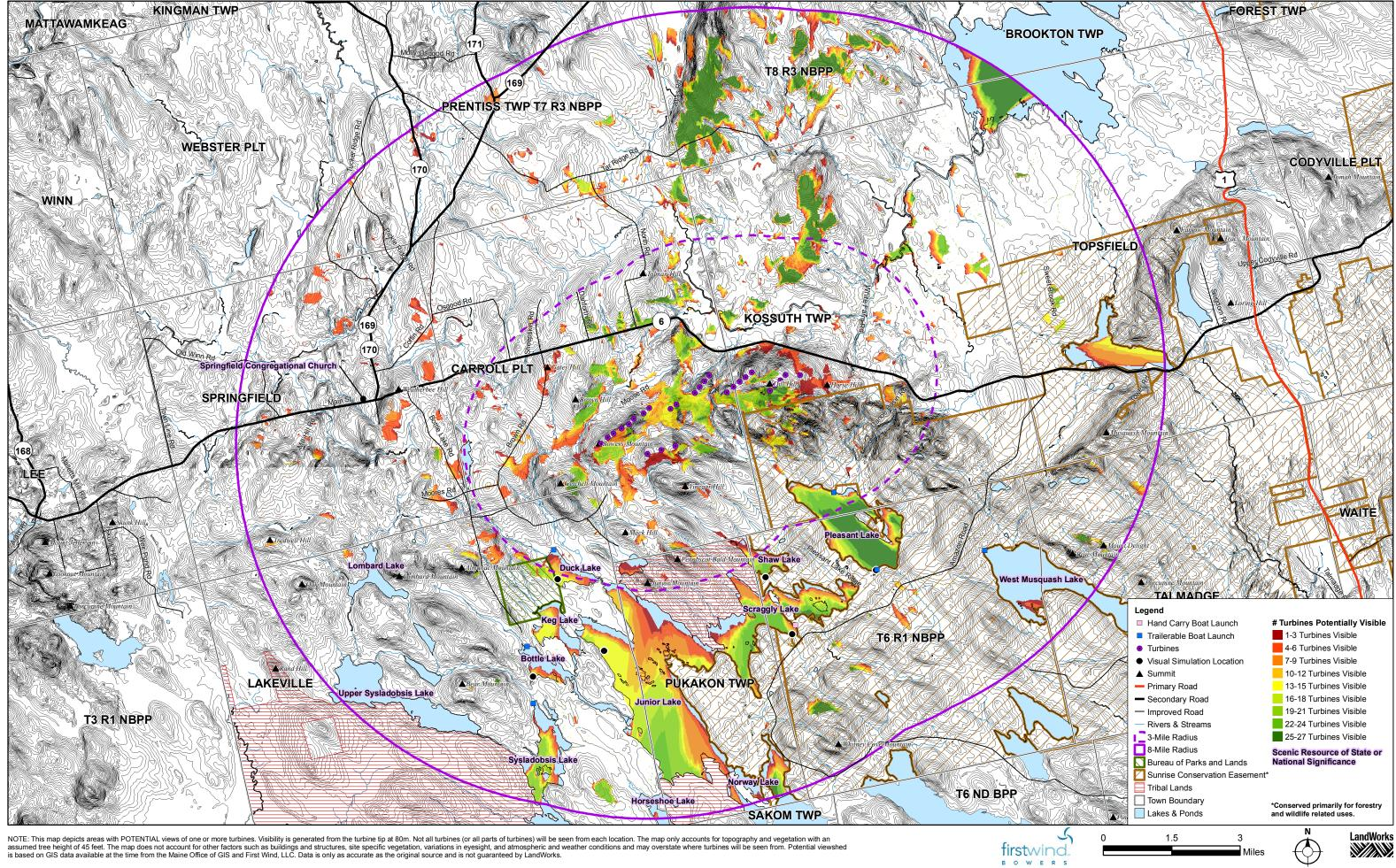


Exhibit 4: VIEWSHED MAP (topography and vegetation/from the hub) | Bowers Wind Project

Drawn by: NS Date: 1.12.11