BRUNSWICK

POWNAL

NORTH YARMOUTH CUMBER-LAND YARMOUTH

FREEPOR

tjd&a

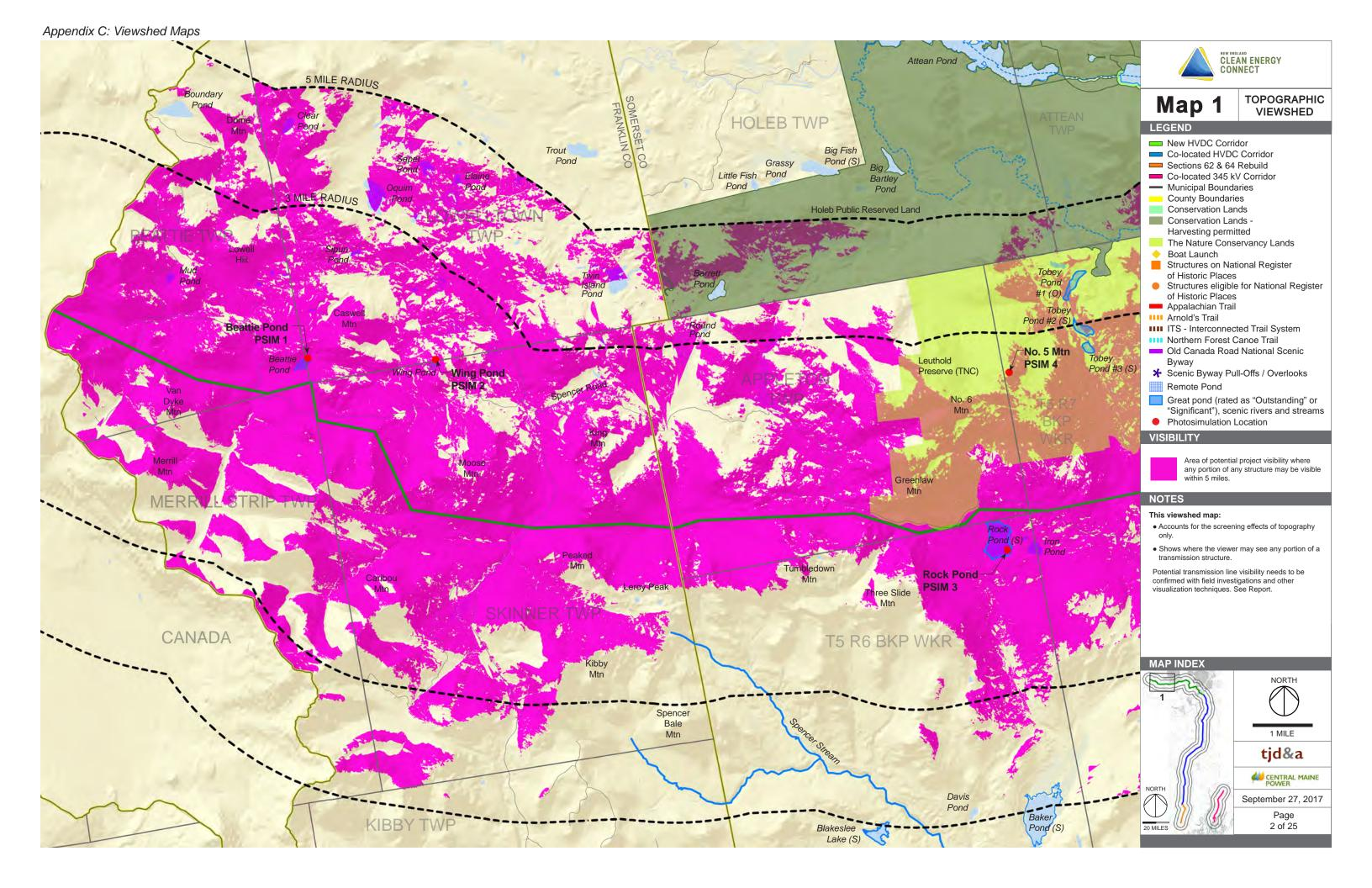
September 27, 2017

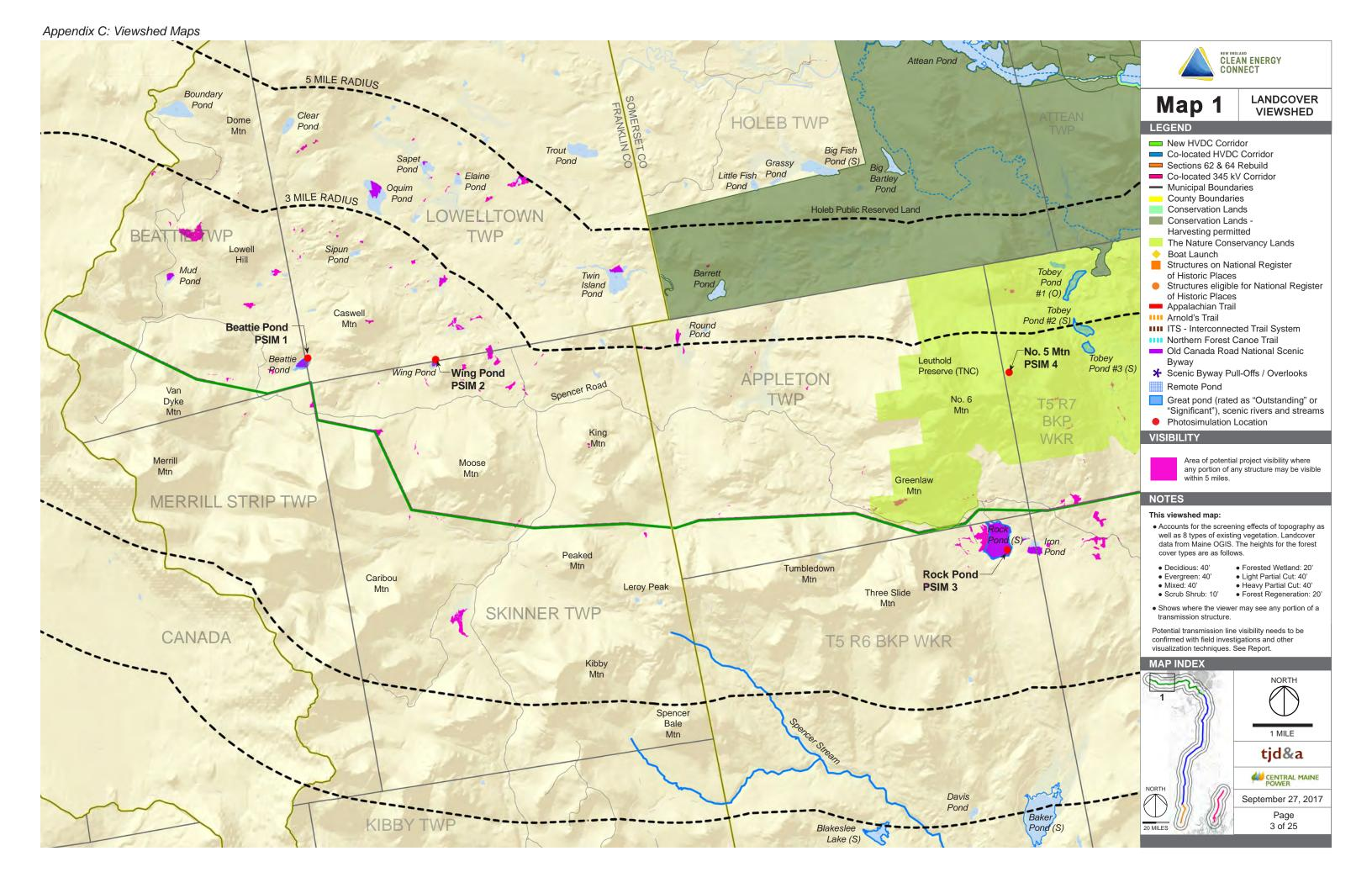
CENTRAL MAINE POWER

Page

1 of 25

BRISTOL





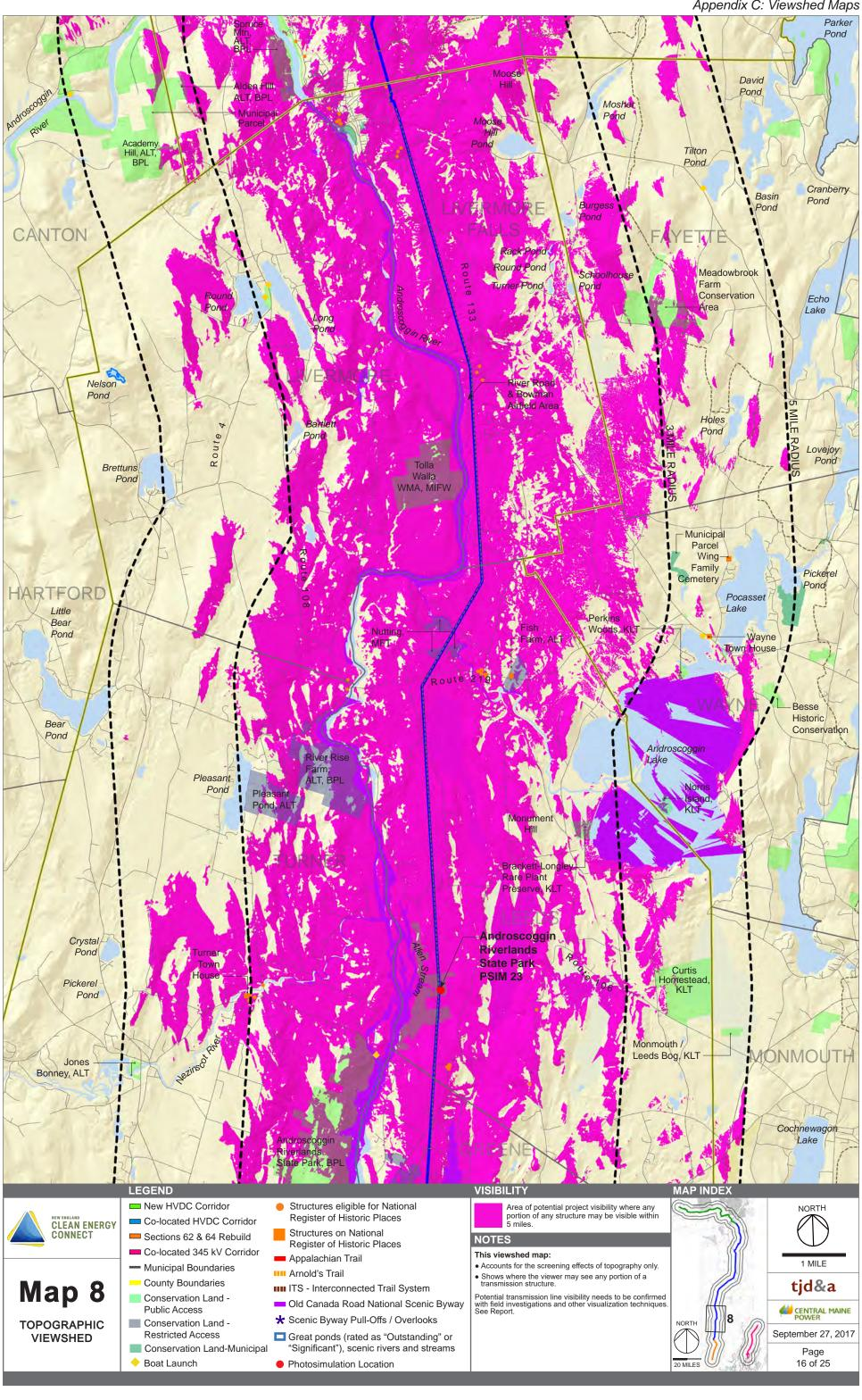
Appendix C: Viewshed Maps CLEAN ENERGY CONNECT **TOPOGRAPHIC** Map 3 **VIEWSHED** LEGEND 3 MILE RADIUS New HVDC Corridor Co-located HVDC Corridor Sections 62 & 64 Rebuild Co-located 345 kV Corridor Municipal Boundaries County Boundaries Conservation Lands Conservation Lands -Harvesting permitted The Nature Conservancy Lands **Moxie Pond - North** Boat Launch **PSIM 13 & 14** Structures on National Register of Historic Places Structures eligible for National Register of Historic Places Appalachian Trail Arnold's Trail III ITS - Interconnected Trail System Northern Forest Canoe Trail Old Canada Road National Scenic Troutdale Byway Road PSIM 18 ★ Scenic Byway Pull-Offs / Overlooks **Moxie** Remote Pond **Stream** Mosquito Mtn Great pond (rated as "Outstanding" or PSIM 16 & 17 "Significant"), scenic rivers and streams Kennebec Photosimulation Location Gorge River VISIBILITY PSIM 10 & 11 Area of potential project visibility where any portion of any structure may be visible within 5 miles. Pleasant Mtn **NOTES** Forks / Grand Falls Trailhead -PSIM A Maine Huts & Trails This viewshed map: • Accounts for the screening effects of topography • Shows where the viewer may see any portion of a transmission structure. Potential transmission line visibility needs to be confirmed with field investigations and other Appalachian Trail visualization techniques. See Report. Corridor, NPS-Pleasant Pond MAP INDEX 5 MILE RADIUS 1 MILE Maine Wilderness Forks, Watershed Trust -Plt S, tjd&a Caratunk Piece Pond, BPL N, BPL CENTRAL MAINE POWER CARATUNK September 27, 2017 Page 20 MILES 6 of 25

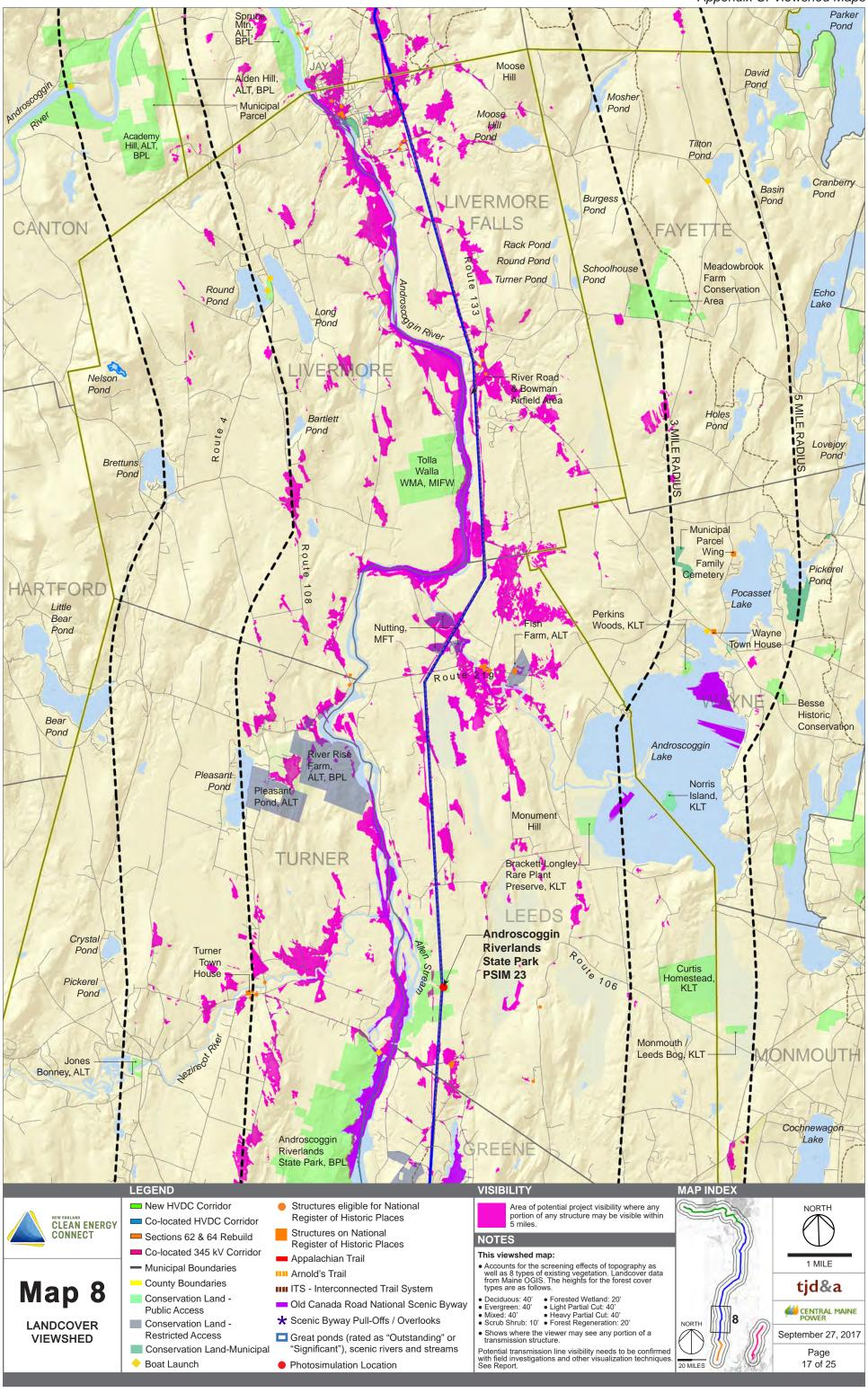
Appendix C: Viewshed Maps CLEAN ENERGY CONNECT Plum Creek Mooshead Region SQUARETOWN **CHASE STREAM TWP** Conservation Easment TWP Island Black Pond (S) Map 3 **LANDCOVER** Pond Knights Nubble **VIEWSHED** Round Pond Horseshoe Dead LEGEND Pond Stream New HVDC Corridor 3 MILE RADIUS Pond Co-located HVDC Corridor Sections 62 & 64 Rebuild Long Bake Co-located 345 kV Corridor Pond Pond — Municipal Boundaries MOXIE GORE EAST MOXIE County Boundaries TWP Conservation Lands Black Brook Pond Conservation Lands -Plum Creek / Harvesting permitted Mooshead Region The Nature Conservancy Lands Conservation Cold Stream Wilson **Moxie Pond - North Boat Launch** Hill Structures on National Register **PSIM 13 & 14** Prescott of Historic Places - Mud Structures eligible for National Register Pond Tobey Draper, Pond Wilson Hill of Historic Places Pond NEFF Pond Appalachian Trail Arnold's Trail III ITS - Interconnected Trail System Northern Forest Canoe Trail JOHNSON Old Canada Road National Scenic Cold **Troutdale** Bvwav MOUNTAIN Stream Road PSIM 18 \* Scenic Byway Pull-Offs / Overlooks Forest, BPL Moxie Mosquito TWP Remote Pond Stream **PSIM 12** Mosquito Mtn Great pond (rated as "Outstanding" or Moxie Falls BPL **PSIM 16 & 17** Pond (O) "Significant"), scenic rivers and streams Kennebec Photosimulation Location Gorge River Forks Plt N, BPL Little Mosquito VISIBILITY **PSIM 10 & 11** Pond Moxie Route 201 Gore, Area of potential project visibility where any portion of any structure may be visible within 5 miles. THE FORKS BPL PSIM 9 **Pleasant Mtn NOTES** West Forks / Grand Falls Trailhead -The Forks **PSIM A** Maine Huts & Trails This viewshed map: Rest Area • Accounts for the screening effects of topography as well as 8 types of existing vegetation. Landcover data from Maine OGIS. The heights for the forest cover types are as follows. • Forested Wetland: 20' 3 MILE RADIUS • Decidious: 40' • Light Partial Cut: 40' • Evergreen: 40' Appalachian Trail Mixed: 40' • Heavy Partial Cut: 40' Salmon Stream Scrub Shrub: 10' • Forest Regeneration: 20' Corridor, NPS West Forks. BPL • Shows where the viewer may see any portion of a transmission structure BOWTOWN Potential transmission line visibility needs to be confirmed with field investigations and other visualization techniques. See Report. Pleasant Pond MAP INDEX 5 MILE RADIUS 1 MILE Maine Wilderness Forks, Watershed Trust -Plt S, tid&a Caratunk Piece Pond, BPL BPL N, BPL CENTRAL MAINE Enchanted Stream CARATUNK September 27, 2017 Page 20 MILES 7 of 25

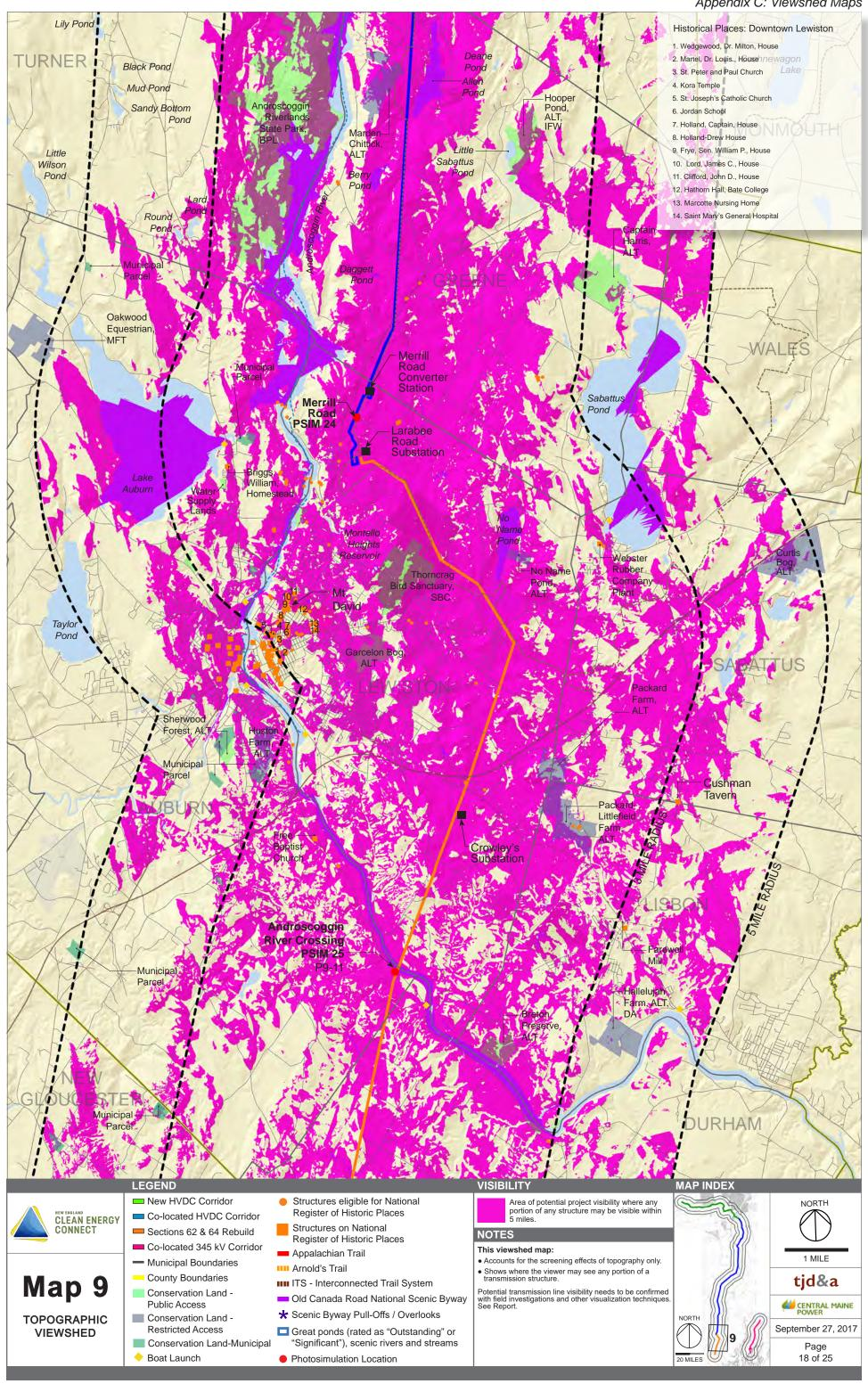
Boat Launch

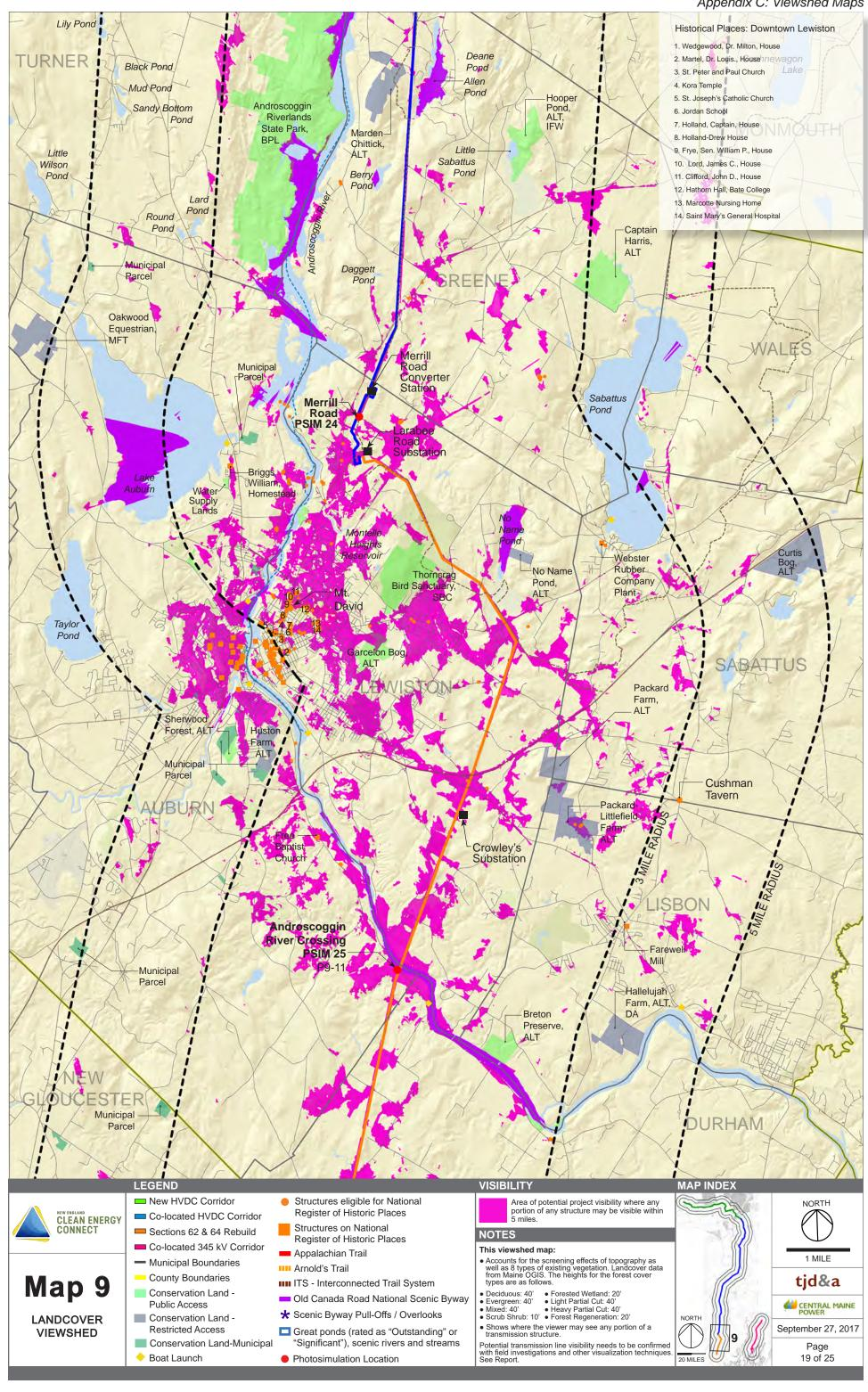
Photosimulation Location

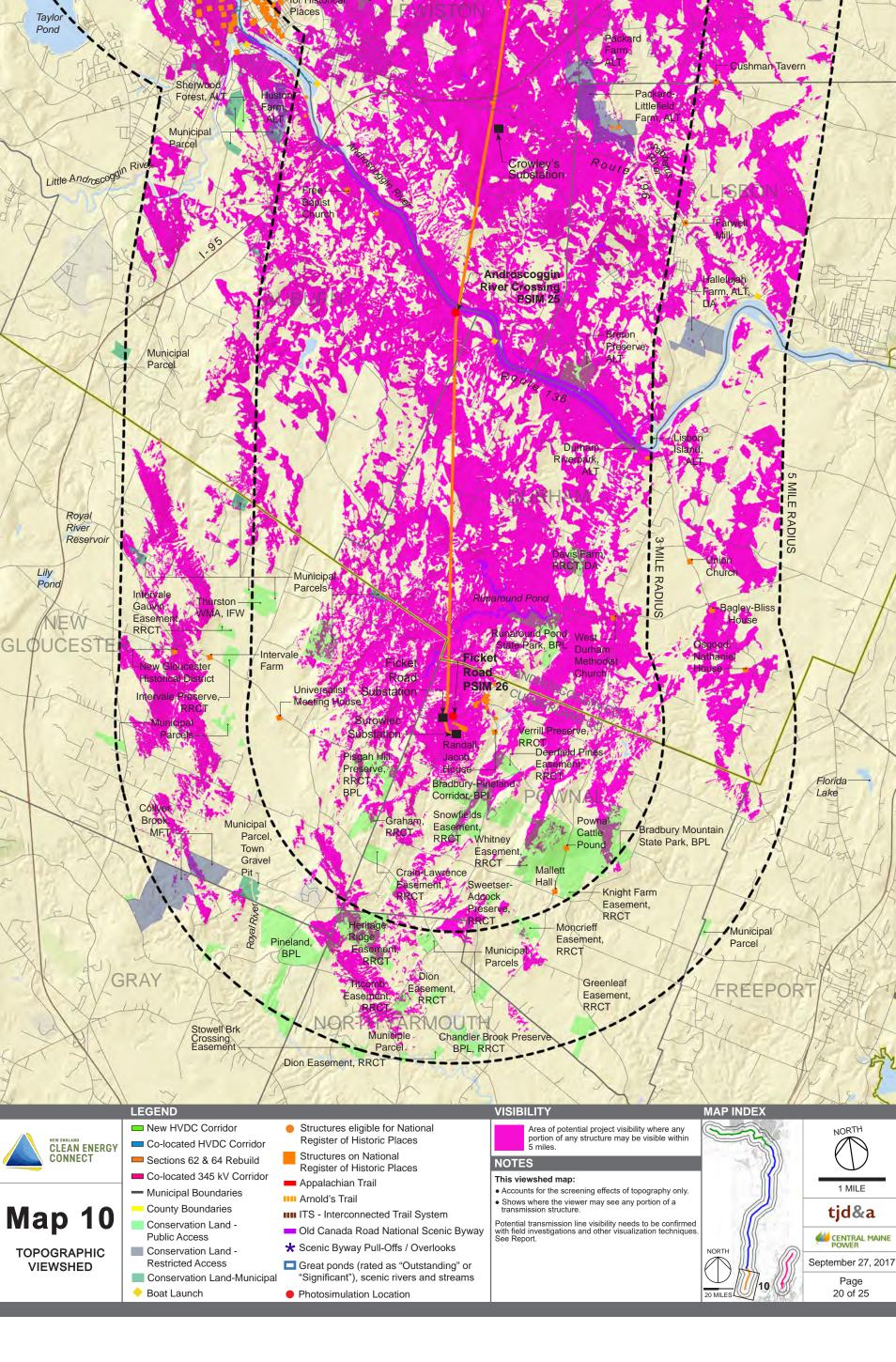
8 of 25











Conservation Land-Municipal

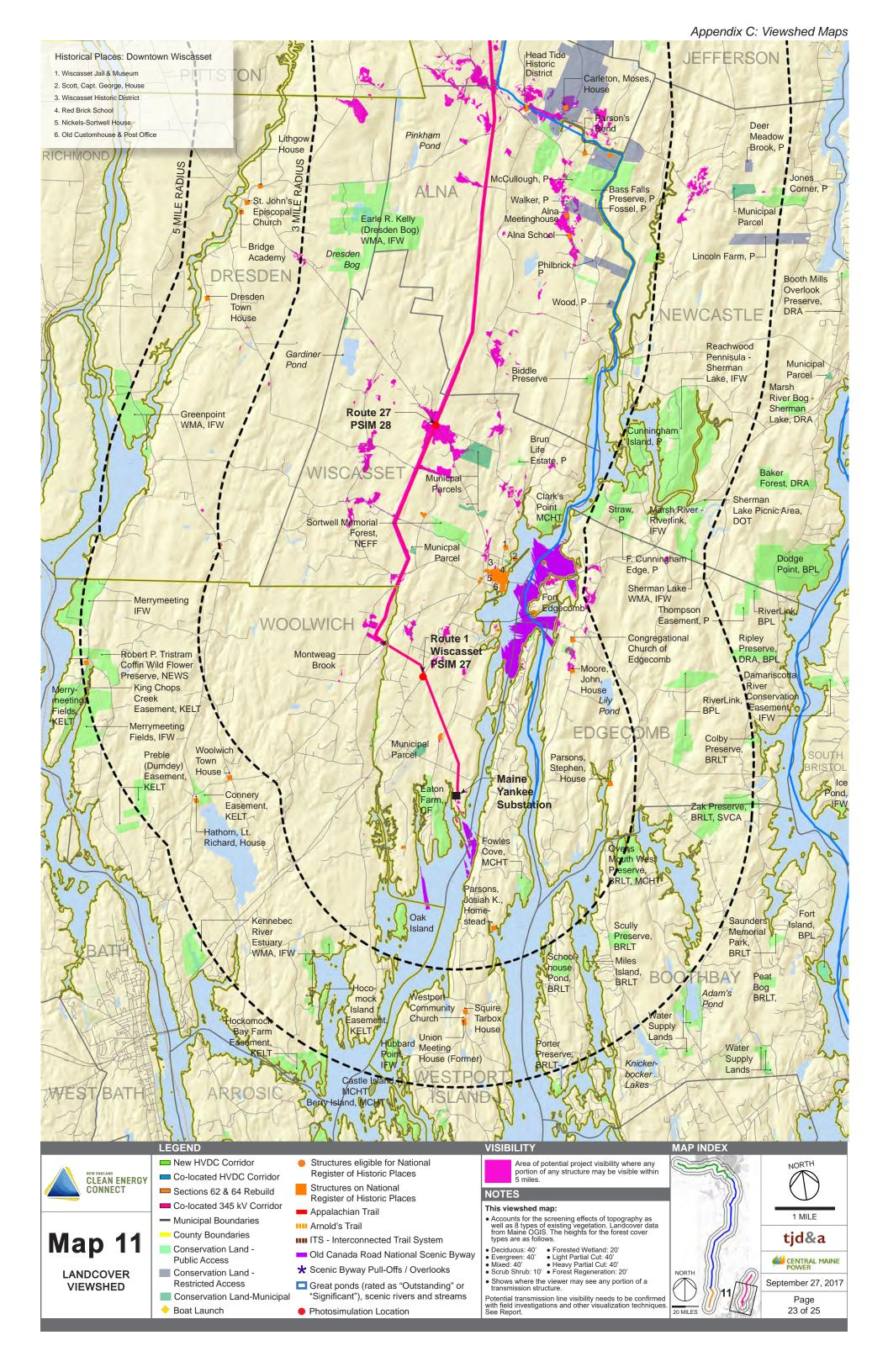
Boat Launch

"Significant"), scenic rivers and streams

Photosimulation Location

Page

22 of 25



Boat Launch

Photosimulation Location

Page

25 of 25